

DIRECTORY

X-RAY MAG is published by Blue Horizons Expedition & Dive Club Copenhagen, Denmark www.bluehorizons.dk www.xray-mag.com

> PUBLISHER & EDITOR-IN-CHIEF Peter Symes psymes@xray-mag.com

MANAGING EDITOR & ART DIRECTOR Gunild Pak Symes gsymes@xray-mag.com

> TECHNICAL MANAGER Søren Reinke soren@bluehorizons.dk

CONTRIBUTORS

Michael Arvedlund Bill Becher Andrey Bizyukin Leigh Cunningham John Collins

Gary Myors Amós Nachoum Garold Sneegas Arne Eriksen Erlina Svenson Nonoy Tan Tony White

Thomas Knutson

Edwin Marcow

Kai Garsea Karen Gowlette Holmes

X-RAY MAG is distributed six times per year on the Internet by Aguascope and Blue Horizons Expedition & Dive Club. All rights reserved. Material in this publication may not be reproduced or transferred electronically in any form

Views and information expressed in articles are those of the individual author and are not necessarily representative of views held by X-RAY MAG or its affiliates.

without written permission.

Unsolicited manuscripts, photographs and illustrations should be e-mailed to asymes@xray-mag.com. Blue Horizons and X-RAY MAG accept no responsibility for unsolicited material sent to its office, nor is it liable for loss or damage to such materials.


SUBSCRIPTION X-RAY MAG International Edition in English is FREE. To subscribe, go to: www.xray-mag.com

NEWS ASSOCIATE



COVER PHOTO Strong current at Barracuda Point, Sipadan Island, Malaysia Photo by Peter Symes

contents



20

MALAYSIAN DIVE EXTRAVAGANZA by Peter Symes Due to heavy tourist traffic and destructive fishing practices by locals, Malaysia has had to close further development in some areas. So, what can we still visit? Lots of areat sites in Sarawak, Sipadan and Sepilock. 43

NEMO'S NOSE by Peter Symes Ever wonder how those fiercely territorial little clown fishes can weave in and out of the stinging tentacles of the anemones they call home? Learn how Nemo lives symbiotically with the poisonous Medusa.

61

EQUIPMENT: POSEIDON ROCKS by Andrey Bizukin Dive manufacturing giant, Poseidon, gets a once over by Equipment editor, Andrey Bizukin, who visited the plant and inspected the bold and the beautiful in dive technology.

66

SCIENCE: FISH FASHION by Michael Symes Is neon yellow the new black for high brow fishes of the coral reefs? Science editor, Michael Symes, discusses the physics behind fish color and its importance to the survival of many fish species. **72**

ICE DIVING IN RUSSIA by Gunild Pak Symes Get on your snowmobile and drive to your dive site, chip a hole in the ice and iump in! That's icediving at the White Sea where a new dive center, Nereis, treats you to a cool adventure.

plus... EDITORIAI

ĒDITORIAL	3
TSUNAMI & NEWS	5
EQUIPMENT	46
BOOKS,CDs,DVDs	50
PROFILE: IAHD	53
Fraser Bathgate	
COLUMN: Weight	56
Leigh Cunningham	
WRECK RAP	58
CONSERVATION:	60
CONSERVATION.	00
Sharks Tales	00
Sharks Tales	



editorial

Revisit them asap

On the date of publication of this issue, more than a month has passed since the tsunami hit Asia. Yet, the numbers of human lives lost are still climbing, and the daily increments in the official body count just never seem to end. Numerous editorials have already been written about the tragedy, and the blanket coverage given by the media has been comprehensive 24/7. There doesn't seem to be much more to say, but the magnitude of this colossal disaster still fills our minds and souls with trepidation, making the significance of all other subjects pale in comparison. Henceforth, this editorial is also about the tsunami, and it also embraces a plea for help on behalf of the many victims and survivors of the disaster.

Help is not just the act of giving to charities. It is also about helping survivors regain their livelihoods, helping them get their businesses back. In the immediate aftermath of the catastrophe, most travel agencies cancelled packages to Asia, flights were cut, and for a while, tourist interest fell sharply. While this may be a natural response to the tragedy, we must not stay away too long.

As the events unfolded and flashed

before us on our TV screens world wide, the media did indeed give us an impression that much of the hardest hit coastlines around the Indian Ocean had experienced total destruction. However, the truth of the matter is that in many areas such as Thailand, with which we as divers are much more familiar than the other hard hit regions of Indonesia and Sri Lanka, the majority of infrastructure and business activities remain intact... not to mention the dive areas are still very dive-able.

Contrary to what most media state, surveyors in Thailand and other areas are discovering that most reefs beyond a kilometer from shorelines experienced very little destruction. Most of these dive sites are in good condition. And in some cases, there

are actually improvements in clarity of the water and there are more fish!

Just a few days after the great waves hit the popular beaches around Phuket, the resort areas were cleaned of debris, hotels reopened, streets were cleared and merchants completed the rebuilding of their shops. It was truly fast work.

Many in our industry have stressed the need to push on with trading with the businesses in the affected areas, and encouraging tourists and divers to return as soon as possible. The locals say that recovering tourism is the best medicine, not only for their own businesses, but for the local population as well. They all depend on tourism for their livelihoods.

But with tourism down to barely a

trickle, many operators in the area are not doing well. So, we ask: Divers, please go back there asap, and postpone buying that new stereo for another year. You don't really need it, do you? But someone on the other side of the world really needs your business just to survive. At this

point, tourism is the best aid you can give.

Thailand has a very big tourism industry. It's economic health depends on this very important sector. To avoid diving in Thailand based on incorrect



Together, we can save a life



Give a man a fish

and he will eat for a

day. Teach a man to


fish and he will eat

for a lifetime.

Old Proverb (Confucius)



3 X-RAY MAG : 3 : 2005 EDITORIAL FEATURES TRAVEL EQUIPMENT & NEWS ECOLOGY PROFILES PORTFOLIO CLASSIFIEI



Dive In To Earth Day the week of April 18 - 24. Grab some friends and install a mooring, do a reef survey, or organize an underwater cleanup. For more information, visit www.coral.org or call (415) 834-0900.









West Marine



information from the media is a big mistake. The best thing you can do to help the tsunami victims is to come, enjoy a vacation and spend your money.

It is tragic that the tsunami took so many lives, and the world grieves their loss, but there are also so many who survived, who are struggling to rebuild their devastated lives, and who need our help now. Without income from tourism, more lives and livelihoods in the affected areas are at stake.

The Thai people are not the only ones to ask tourists and divers to come back to visit. Mustafa Lutfi, the Minister of Tourism in the Maldives said, "We had 17, 000 tourists in the country when this happened, but today those numbers have dropped by half. Our message to the tourists is, that it is time for them to contribute to the recovery of the Maldives," he said. "The best way to do this is to visit us again. Enjoy yourself and help us in the process."

Indeed, some divers are going pro-active. Dive Aid was formed recently by a group of dive instructors in the U.K. who met in Thailand and became friends. They have organized this non-profit organization to raise support for some of the communities in Thailand that had previously earned their liveli-

hoods from the dive industry as well as financial aid and equipment for expatriate dive instructors and dive centres who lost everything in the disaster. Now, Dive Aid is joining with the Disaster Emergency Committee and Diving Leisure of London to run an unique fund-raising event — a 24 hour dive-a-thon. See www.diveaid. org.uk

So, get involved, dive in Asia, help some people, get some sun and have some fun in the process.

Gunild & Peter Symes Editors X-RAY MAG



Organiser and Management:

OceanNEnvironment Ltd ACN No: 873 67085 P.O. Box 2138, Carlingford, NSW 2118, Australia Tel: 61 (02) 9 686 3688 Fax: 61 (02) 9 686 8438 cts@oneocean.com, *www.celebratethesea.com*



Participate in the Biggest Event of the Sea in 2005

Celebrate the Sea is now in its fourth year, after a successful beginning in 2002, the festival has grown to the largest of its kind in the Asia Pacific. After two great festivals in Kuala Lumpur in 2003 and 2004, we return to Singapore and the Suntec City Convention Centre in 2005. Continuing from our previous years we have as special guests some of the world's greatest underwater luminaries. Already confirmed for Celebrate the Sea 2005 are National Geographic Explorer in Residence, Dr. Sylvia Earle, National Geographic Photographer David Doubilet and Australia's own marine adventurer Neville Coleman. We will hold a series of workshops and lectures on underwater photography, exploration, marine science and the latest digital techniques. Celebrate the Sea exhibitors will include resorts and dive operators in the Asia Pacific, photographic equipment manufacturers, environmental groups and more. Award winning underwater documentaries from Antibes and previous winners of Celebrate the Sea will be shown during the festival. Our international photographic and video competitions attract entries from all over the world, finalists will be on display at Celebrate the Sea in our galleries.











Supported and Endorsed by:









Venue: Suntec City Convention Centre Level 3, Gallery.

Date: Friday June 3 to Sunday June 5 2005

Opening times: 10:00-20:00 (Friday); 10:00-18:00 (Saturday & Sunday)

Visitors: 10,000 expected over three days; 250 masterpass holders in our workshop track. Exhibitors: Dive resorts, Liveaboard operators, dive equipment manufacturers,

environmental NGO's, photographic equipment and more.



X-RAY MAG: 3: 2005 EDITORIAL FEATURES TRAVEL EQUIPMENT & NEWS ECOLOGY PROFILES PORTFOLIO CLASSIFI



After reports of destroyed coral reefs and uprooted mangrove forests began trickling in, the United Nations set aside \$1 million to assess environmental damage following the tsunami in Asia

Only small parts of the coral reefs affected

After a month of various investigations into the effect of the Tsunami on the coral reefs, the emerging picture is that the tidal waves that devasted so many human lives only had a limited and very localized effect on the coral reefs.

On the other hand, marine experts have called for a prompt clean-up to save coral reefs and other marine lives. The worst damage seems to have been caused by silt, debris and objects deposited on the reefs.

text by Peter Symes



While attention is clearly focused on the human tragedy caused by the tsunami in December, some dive operators and marine biologists are reporting that from Sri Lanka to Thailand, corals could be suffocating under layers of mud and heaps of rotten fish. They report that beach fronts are clogged, and rare turtle nesting sites have been washed out to sea. Both countries were hard hit by the tsunami setting off an environmental and economic setback that may take decades or longer to recover from.

"Some of the reefs around Sri Lanka and Phuket would likely be pretty severely damaged because big waves hit them pretty close into shore. It's going to depend on the size of the waves that hit," said Michael Keogh, professor of marine

ecology at the University of Melbourne, to Reuters.

Deep-sea creatures are believed to have escaped unscathed from the massive auake, while marine life from shore to about a mile out to sea suffered the worst damage. Offshore environments were probably unaffected. and some biologists speculate that marine mammals such as whales and dolphins swimming near shore when the tsunami struck may have sensed the strange seas and headed for deeper waters, where the giant waves were barely noticeable.

Damage The worst marine damage is concentrated 100 meters to a kilometer from shore where the coastal ecosystems were exposed to the full force of the crushing wall

is," added Michael Keogh.

"There is a huge natural cost, but what it is, is still to be determined," said Lynne Hale, director of the alobal marine initiative for the Nature Conservancy, who worked in Thailand's Phuket Island and Sri Lanka for many years. A UN task force based in Geneva will now assess how environmental damage threatens human health, and the toll on the ecological resources which support both tourism and the fishing industry.

Scientists don't have much historical data about the long and short term damage tsunamis can cause on marine ecosystems. What is known is that in 1883, when the Krakatoa volcano exploded and sent a giant tsunami washing over Indonesia,

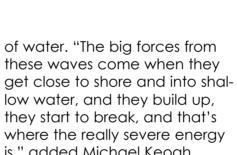
coral heads that weighed hundreds of tons were thrown hundreds of feet inland. And after the 1964 tsunami in Alaska. (see sidebar), a few reports noted that baby salmon were killed, although it's unclear how many. But the recent quake was of immense magnitude, and the reefs were already stressed from fishing, tourism, pollution and alobal warming.

As dive operators and

localized and patchy.

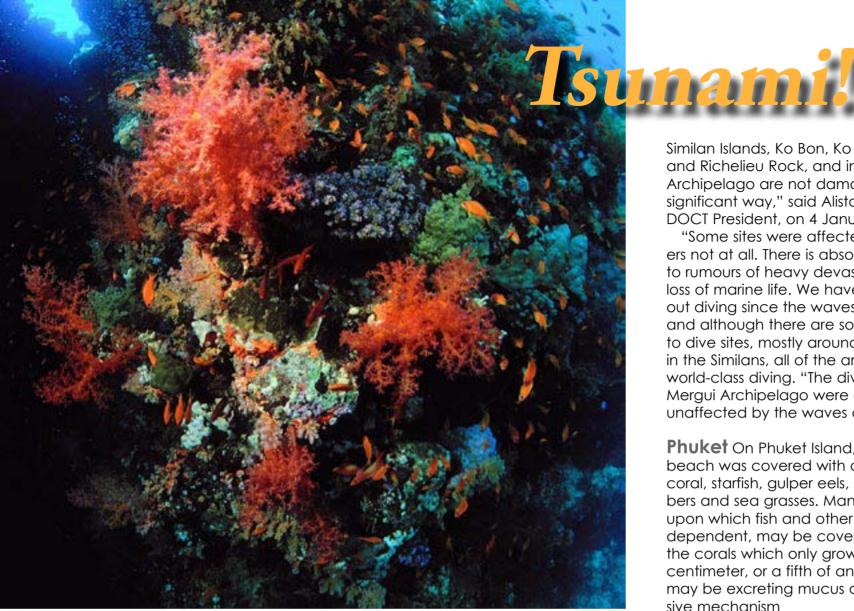
At the same time, another effect has been observed. It seems that there are more fish on the reefs now than before. Whether this is an effect of the tsunami, or what the cause is, remains unclear, but it is known that many species stay closer to the reef when they feel threatened. It may also be an artifact of so many fishing boats being destroyed by the waves.

The United Nations Development Programme (UNDP) said a disaster assessment mission found that, on average, just five percent of the coral reefs alona the coast and around the main tsunami affected islands had been damaged. UNDP said the reefs were littered with potentially deadly debris and needed to be cleaned. They said the reefs around the Phi Phi Islands and around the Similan, an archipelago with world-class dive sites, were particularly hard-hit.



researchers began sending reports to the World Fish Center in Malaysia, an international fisheries research center, it was, at first, a bleak picture of the region's treasured coastal waters. In Sri Lanka and Thailand, coral damage is reported to be severe. Trees crashed down onto the reefs, ripping many of the corals, some hundreds of years old, apart. Many fish washed ashore. However, according to preliminary surveys, it seems that damage to the reefs have been very





FILEOTO BY PETER SYMES

Aceh Information is still very scant, but one coral reef researcher recieved information from a local newspaper that conditions of the coral reefs around Weh Island near northern Aceh, is the same as before the tsunami devastated the area. This is surprising considering the total devastation on land. Around Banda Aceh, where most of the tsunami's victims were found, a lot of deep sea fish were found on land. Other areas do not seem to have been surveyed yet.

> It seems that there are more fish on the reefs now than before

Thailand The tsunami hit six provinces of Thailand along the coastline of the Andaman Sea, namely, Ranong, Phang Nga, Phuket, Krabi, Trang and Satun. The Department of Marine and Coastal Resources, seven Thai universities and the dive centres conducted a survey shortly after the disaster. (See sidebar) They employed experienced dive masters to estimate damage done to recognized dive sites. The areas surveyed were Surin Islands, Similan archipelago, and the southern Phangaga Bay, the sites closest to Phuket. (See also the letter from Jeroen Deknatel, managing direction of Ocean Rover Liveaboards) It seems that most of the underwater environment has been left largely undamaged by the tsunami. "Dive sites along the coast, including the

Similan Islands, Ko Bon, Ko Tachai, Surin and Richelieu Rock, and into the Meraui Archipelago are not damaged in any significant way," said Alistair Beveridge, DOCT President, on 4 January.

"Some sites were affected slightly, others not at all. There is absolutely no truth to rumours of heavy devastation and loss of marine life. We have had divers out diving since the waves and surge hit, and although there are some changes to dive sites, mostly around Island No. 9 in the Similans, all of the areas still offer world-class diving. "The dive sites in the Mergui Archipelago were completely unaffected by the waves or surges."

Phuket On Phuket Island, one popular beach was covered with dead staghorn coral, starfish, aulper eels, sea cucumbers and sea grasses. Many of the reefs, upon which fish and other organisms are dependent, may be covered in mud, and the corals which only grow about half a centimeter, or a fifth of an inch, a year, may be excreting mucus as a defen-

sive mechanism against the mud, expending energy that weakens the coral, stated a researcher with the World Fish Center.

Similan Thai oceanographer, Sakanan Plathong, professor at the Prince of Songkhla University, said a preliminary survey showed 20% of the reefs examined around the Similan islands were destroyed, but about 60% of the reefs had fallen over and need to be turned upright.

"Diving operations, both in terms of liveaboard boats, day trips and courses, remain unaffected and unchanged. "Dive sites along the coast, including the Similan Islands, Ko Bon, Ko Tachai, Surin and Richelieu Rock, and into the Mergui Archipelago are not damaged in any significant way.

> Alistair Beveridge, President, Dive Operators Club of Thailand, on January 4.

Platong called for up to 200 volunteer divers to help save coral reefs damaged by the tsunami. If divers managed to move fallen reefs back into an upright position within a month, the coral should survive and keep growing, Sakanan said. Platona also called for at least a temporary ban on diving at three sites, including the Chinese Wall, Christmas Point and Snapper Alley — all located around the Similar islands. While many reefs have suffered extensive damage, it is also clear that the reefs will eventually repair themselves. "A tsunami is not a new phenomenon," said Plathong.

Andamans "We understand that serious damage has been caused to the coral reefs of the Andaman and Nicobar archipelago by the tsunami," said D.R.K Sastry, India's Zoological Survey's regional director in the Andamans. "Even strong cyclones or powerful currents can cause much damage to the reefs, so it is only to be expected that such high and fast wave action would ravage the reefs and cause extensive damage." He said that the "Andaman coral reefs are very rich in spread and diversity. second only to the Great Barrier Reef in Australia." Branching corals are the most

> fragile and were likely to have been the worst hit by the tsunami waves. "Whether the coral reefs in the Andamans can recover would depend on the extent of the immediate damage caused by the fast and high waves and the inevitable posttsunami siltation of the reefs," Sastry added. To confirm whether the topography of the Andaman and Nicobar Islands has changed after the large-scale devastation of its landmass due to the tsunami, a team of surveyors and ocean study experts will undertake a massive survey in the Union Territory.

The facts and numbers

Department of Marine and Coastal Resources, seven Thai universities and volunteer diving groups conducted a rapid assessment program from December 30, 2004, to January 15, 2005, by using a survey method developed by Thai researchers.

A total of 175 study sites were completely carried out, and the impacts of tsunami on coral reefs were categorized into five groups, i.e., no impact, very low impact (1-10% of corals damaged), low impact (11-30% of corals damaged), moderate impact (31-50% of corals damaged) and high impact (more than 50% of corals damaged).

Only 13% of the study sites were reported as "high impact." 40% of the sites had no impact. Percentage of study sites showing very low impact, low impact and moderate impact were 21%, 17% and 9%, respectively.

The preliminary findings:

- Reef damage is considerably less than was expected and initially reported.
- Significant damage is patchy and very localized.
- Damage followed no obvious pat-
- Fish stocks appear to be benefiting from reduced fishing effort.
- Exposed shallow fringing reefs sustained the most damage.
- · Coral with delicate and inticate structures were most susceptible to impact.
- Similan Island no. 9 and Surin suffered most of the serious damage.
- Other parts of the heavily damaged sites are still considered diveable, with abundant fish life.
- Famous sites such as Shark Point, Richlieu Rock and Hin Daeng are untouched.
- The reefs of Myanmar appear completely unscathed.



It's called

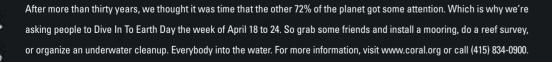
Earth Day.

That's not to say

we need to treat it

like Dirt Day.





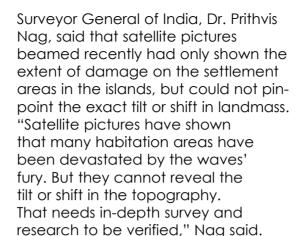












Maldives In the Maldives, the eastern part of the islands was worst hit. with dead coral and sand covering the runway at Hulule International Airport. Some scientists said human activity in the coastal zone contributed to the immense damage on shore, such as the building of tourist hotels too close to the water and tearing out mangrove forests to put in shrimp aquaculture farms throughout Asia. But others say that while the lack of mangrove forests probably exacerbated the destruction, it's unlikely that they would have slowed the tsunami's enormous volume of water. More on this discussion in "Mangroves and Man, page 8).

Sri Lanka Around the coast of Sri Lanka coral reefs seem to have

suffered much less damage from the Indian Ocean tsunami than was initially feared.

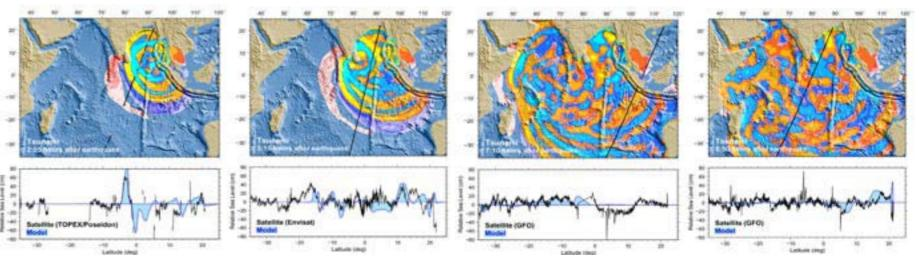
Jerker Tamelander, marine programme co-ordinator of the World Conservation Union in Sri Lanka, completed a survey of reefs of Sri Lanka's south-west coast, conducting a rapid assessment of environmental damage to coral reefs and sea-grass beds. He told BBC World Service's Science In Action programme that the damage is very patchy. It varies a lot, from one area to another, and it varies a lot within a given area.

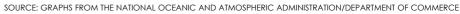
In comparison with significant destruction of terrestrial ecosystems, the underwater coral has not been so badly affected. Tamelander explained that much of the damage had been caused by rubble depositing on the coral. A lot of the mechanical damage seems to have been caused by boats washing over coral reefs, and in turn pushing over large boulders. So, there is very site-specific damage — whereas on the broad scale, the mechanical damage is much less.

Some of the damage came from material washed out to sea from land, including motorcycles and TV sets, resulting in quite significant amounts of debris on several reefs.

India The tsunami that wrought destruction in many coastal regions also caused damage to the marine ecology. To study the exact nature and extent of the devastation, India's most prestigious scientific research vessel, Sagar Sampada, is now on a 'tsunami expedition' to the country's east and west coasts, which were ravaged by the killer waves. Sagar Sampada is a multi-purpose fisheries and oceanographic research vessel. It left Kochi harbour in mid-January to make an on-thespot assessment of how the tsunami impacted the marine wealth, the sea bottom and its living resources. The ship will also collect data on sea organisms, sediment samples and check hydrographic parameters at the tsunami-hit coasts. On board, is a team of 12 top researchers. oceanographers and scientists from across the country, headed by Dr. R. Damodaran. "It is the first major research project to understand how the sea behaved during the tsunami. We will study the current state of marine resources and hydrographic characters of the sea, including dissolved oxygen content, turbidity, salin-

Isunami

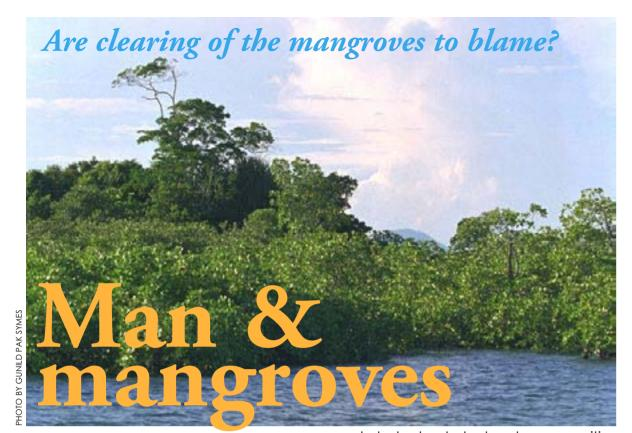




itv and nutrients." ■



X-RAY MAG: 3: 2005 EDITORIAL FEATURES TRAVEL EQUIPMENT & NEWS ECOLOGY PROFILES PORTFOLIO CLASSIFI



Many communities on the Indian Ocean benefited when mangroves took the brunt of the massive waves, saving populations living further inland, but vast areas of the swampy coastal forests were destroyed and need replanting, according to the United Nations.

Parts of India and Myanmar, where coral reefs and manaroves remained intact. fared much better when the waves hit than the denuded coastlines of Thailand and parts of Sri Lanka, where poor beachdwelling fishing communities cleared manaroves and started shrimp farms to feed the huge Western demand for cheap prawns. Mangroves can help protect coastal areas from future tidal waves, and some governments now say they will step up mangrove planting and conservation to this end. Manaroves, trees whose tangled roots grow above ground in coastal swamps, are also a unique habitat for wildlife like migratory birds, monkeys, lizards and turtles. "Replanting would not only benefit the environ-

ment, but also help local communities economically by providing forest products, including timber, poles, fuel wood and thatch for houses," the United Nations Food and Agricultural Organization (FAO) said. The FAO said that, indirectly, replanting also provides spawning grounds and nutrients for fish and shellfish.

But manaroves should not be considered a panacea to the threat of tsunamis or typhoons warns Mette Loyche Wilkie, an FAO expert on manaroves. Governments should not be tempted to undertake massive new plantations in the hope of agining better protection, as this could do more harm than good to humans and the environment. Narrow mangrove strips provide little protection and can easily be ripped up and hurled inland, adding to the hazards faced by nearby populations. The FAO also reflected the concerns of environmentalists who have criticized previous plantation projects that have damaged existing forest ecosystems in favour of a particular type of mangrove, which may not be right for the local environment. The UN organisation does not recommend massive planting of mangroves in areas where they would replace other valuable ecosystems, such as turtle nesting grounds and sea grass beds.

Unsubstantiated news, manipulation and speculation in disaster stories

Following the disaster, many members of the media were quick to paint a very glum picture of the impact the tsunami had on the reefs and underwater habitats. Too quick, too premature and worse still, also completely wrong. A leading member of the local dive industry has this scathing comment:

Much to our dismay, there are many unsubstantiated news stories about the 'total destruction' of Phuket's coral reefs. Even our own effort to bring a CBS team to the Similans for a first hand look turned into a nightmare when they broke their promise and turned it into vet another "spectacular disaster" story. Our crew and passengers were auoted out of context, and our underwater video footage was used incorrectly. Never again!



Photo by Ocean Rover's in-house photo pro, Mark Strickland, of the reef at Similan Islands after the tsunami

Several statements about reef destruc- wild current. Highly popular divesites such islands and check out what was really going on. That started all the rumours with abundant fish life. we are now fighting.

received: "The coral ground Thailand must have been blown to bits by the tsuproblem is, that many people do not understand the mechanics. Tsunamis water, not in the deep!

The Mergui Archipelago in Myanmar was largely unaffected. Ocean Rover was there when the tsunami hit Phuket only 'weird' currents. Based on our own dive-crew's observations as the Ocean Rover traveled south from Myanmar we know them at this moment:

Rock: No damage moved some of the rubaged. Ko Bon: Minimal damage to The Ridge. Similan Islands: Damage the shallow part of some **htm.** fringe reefs. A few of the rock formations had soft

tion were made by so-called experts as Fantasea Reef are in fine shape. As on within hours of the disaster, before anyone even had a chance to dive the was, seems to have had a 'cleansing effect' and water was clear and calm everywhere

As you can see, initial reports are A quote from one of many e-mails we encouraging and very different from what the media would have us believe. Surely, more damage will be recorded nami — how could it be otherwise?" The as data flows in but there is no reason for gloom. We will continue to update reef reports at the Divesite Reports page wreak havoc on shore and in shallow of our website as we learn more, and post dated pictures as soon as we have them. Meanwhile, please pass on to us any news, good or bad, that you hear about our area, so we can investigate and did not experience any large waves, any wild claims and get the truth out on the Internet.

How you can help We have received back to Phuket, these are the facts as hundreds of messages of support, and we are touched by everyone's concern. The Burma Banks: No damage. Richelieu Many of you have expressed a wish to contribute money, but worry that contribut the strong current butions will simply be absorbed into the machinery of some mega aid agency. ble at the base of the People want to be certain that their rock. Surin Islands: some donation reaches those who really need of the shallow, hard coral it. There are several reputable organizafringe reefs show dam- tions in Phuket setting up relief funds. One age. Ko Tachai: Some such organization is the Rotary Club of damage in the shallows. Patona Beach. The fund aims to supply Twin Peaks undam- immediate, as well as long term financial aid (e.g. scholarships) for children who lost their parents in the tsunami.

> You can make a donation on-line at: appears to be limited to www.rotarypatong.org/tsunamirelief1.

> Jeroen Deknatel is the managing director coral removed by the of Fantasea / Ocean Rover live aboards.



couple of mechanical

After being in operation for 40 years, and carrying out outstanding work, this famous deep-sea research submersible is finally going into retirement.

Alvin, which was owned and operated and reconstructions. by Woods Hole Oceanographic Institution Alvin could eventually (WHOI), was named after WHOI engineer Allyn Vine, who first envisioned a deepsea research vessel in the 1930s. As Allyn Vine said back in 1956 "If you are going to tle is built to withstand observe something, you can't do better than send real people to do it". So what better way to really observe deep submarine life than sending people down to the the high pressure of the depths to do so.

Entering service in 1964, Alvin was the three portholes and a

first deep-sea submersible capable of carrying passengers, usually a pilot and two observers. Its first untethered dive was just 35 ft. After numerous upgrades dive to a depth of 14764 ft i.e. nearly 5000 m.

Just as the space shutthe near total vacuum of outer space. Alvin was built to withstand ocean depths. It had



Alvin being lauched from her mothership SOURCE: oceanexplorer.noaa.gov

Photo: Woods Hole Oceanographic Institution arms which enabled samples to be gathered for later examination on land. The titanium-hulled submersible could remain below for 10 hours under normal conditions, although its life support system would allow the vessel and its occupants to remain underwater for 72 hours. A typical dive lasted about 6 hours, although a dive to the bottom of the Mid-Atlantic took only

this purpose it was equipped with various light sources enabling observations to be made in the otherwise pitch-black waters. It also had a number of sophisticated electronic instruments for measuring magnetic fields, heat flows, etc. Claim to fame But what made Alvin so famous? It has taken 12000 people on over 4000 dives, and it is said that Alvin featured in nearly 2000 scientific papers.

In cooperation with two French submers-

The pressure sphere was slightly less than

two meters in diameter, so there wasn't

much room for high jinks of any sort. It

was capable of maneuvering around

rugged bottom areas and could hover

in midwater to perform scientific tasks,

or take still and video photography. For

ibles, Cyana and Archimade, it helped confirm the theory of plate tectonics and continental drift. Using the Alvin, scientists found some 300 new species of animals. It discovered the first hydrothermal vents more than 99% of the sea floor to depths of off the Galapagos Islands, and went on to discover many others. It was also one of the first submersibles to explore the Mid-Atlantic ridae.

Imax movie

Volcanoes of the Deep Sea is a giant screen science adventure that fol-

lows a team of scientists on the submersible Alvin

as they dive to

research mysterious hydrothermal vents on the midocean ridae.

VOLCANOES

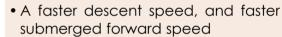
Among its non-scientific efforts, it explored the Titanic, and it retrieved a hydrogen bomb after it was accidently dropped into the Mediterranean.

But it was not all been plain sailing, soto-speak. In 1968 Alvin broke free of the cables used to lower it into the water, and it sank more than 5000 feet to the bottom. It remained there for 11 months before being recovered. Fortunately, due to the very low temperatures and anaerobic conditions, it was still in excellent condition, apart from some damage occured during recovery.


Replacement All-in-all, then, Alvin was a superbly equipped vessel for oceanic research. But even the tremendous capabilities of Alvin, based as they were on older technologies, were being stretched in the search for new knowledge of the oceans and their depths. Russia, France and Japan now have more advanced vehicles. Therefore Alvin had to be replaced. The US National Science Foundation, NSF, has thus announced that it would fund a new vehicle to be operated, as was Alvin, by WHOI.

The replacement vehicle, to be completed in 2008, will be capable of reaching

6500 meters. Apart from being able to dive much deeper, WHOI state that it will have several major improvements over Alvin: Thus, the new submersible will provide a



- Better visibility and lighting for the pilot and two observers, with five view ports instead of the previous three
- A variable ballast system that will enable the vehicle to hover to conduct mid-water research at multiple depths anywhere in the water column on a single dive
- Improved ergonomics and more space in the 2.1-meter diameter personnel sphere for the pilot and two scientists
- The ability to carry heavier science payloads, and more storage space for samples
- Improved sensors, tools and data collection systems
- Improved maneuverability and manipulation, and upgraded navigation systems
- Higher speed data-communication with the surface ship, and via satellite to shore



about 21/2 hours.



news Edited by Peter Symes

Alvin

greatly expanded access for scientific by more simple research in areas of the ocean which are as vet unexplored. One wonders submersibles. what exciting discoveries will be made. An example

In the meantime While we are await- Serafina. ing with some impatience for Alvin's replacement, there are several other vessels available to carry out deep-sea research. Among these are Pisces IV and Pisces V. These three-person submersibles are operated by HURL, the Hawai'i Undersea Research Laboratory. They can operate down to a depth of 2000 meters. This operating depth is ideal for the waters around the Hawaiian Islands majority of their operations.

least one of the cameras is on at all times there might be one problem. It could during a dive.

In addition to video capabilities. each submersible has two manipulator arms. A skilled pilot can use the arms to collect samples, biological or geological, and store them in a mounted sample basket. In addition to collecting samples, the arms can be used for many other tasks, including the placement of small temperature recorders into hydrothermal vents, or to gently push the submersibles backwards when the pilot wants to avoid stirring up sediments with the thrusters.

These two, like the Alvin, are very sophisticated machines, much of whose technology is used to support the lives of the operators in the oceanic depths. Despite Allyn Vine's dictum, however, much useful undersea work can be carried out

autonomous of this is the

Serafina This is a 40 cmlong, self-controlled submarine that can

a range of scientific tasks. Designed by a team, led by Dr. Zimmer Uwe, at the Australian National University, it could where Pisces IV and V conduct the vast also be used in shipwreck recovery, and in search and rescue missions. Although The primary data that comes from the there are many advantages in being so submersible dives are videos. Each sub is small, for example, being easy to pressuequipped with three digital cameras. At rise and handle, Dr Zimmer thought that

Photo: Woods Hole Oceanographic Institution

dive to around 5000 meters, and perform possibly be eaten by an aquatic preda-

Hawai'i Undersea Research Lab's submersible Pisces V being launched





from its support vessel R/V Ka'imikai-o-Kanaloa.

Back in those days

... the never ending substory

New possibilites for sightseeing

Both Alvin and the new Pisces IV and the craft will be available for hire by the V are research vessels with very limited public and corparations, it has been built space for crew, and are certainly not intended for mere sightseeing. So, until now, subsurface sightseeing has mainly been a privilege of the few. However, it has now becoming possible for ordinary tourists to experience directly for themselves the wonders of the subsurface world.

Two submarines, nearing completion in China, have been built specifically for underwater tourism. The submarines. entitled Haitai One and HaitaiTwo, which can descend to a depth of 30 meters. can each hold 48 tourists, all of whom will have a window through which to view the underwater landscape. The vessels will be delivered to Thailand.

In a slightly more modest fashion, a mini-submarine, now under completion in Plymouth, UK, will enable six passengers

to be used for serious research. This six-seater submarine is being operated by Plymouth's National Maritime

Museum, and it expects fairly soon to be able to take bookings for submarine



voyages out to Europe's first artificial divto view the underwater world. It weighs ing reef. The museum created this artifi-18 tonnes and is 11.2 metres long, and is cial reef when it scuttled the decommiscapable of diving to 300 meters. Although sioned frigate HMS Scylla in Whitsand Bay,

> Cornwall. Many divers have already explored this new reef, but now non-divers will be able to take an hour-long trip around the wreck aboard the submarine. The first public tours will probably take place next year in the summer. Tickets have been seen announced at £260 on the internet.



An artists impression of the new tourist sub in Plymouth, called Alicia



















Edited by Michael Symes





Thousands of New Species

Most of the Earth's teeming biodiversity is microbial in nature, particularly in the oceans where microorganisms account for more than 90 percent of the biomass. CoML, the Census of Marine Life, is a growing global network of researchers in more than 70 nations engaged in a ten-year initiative to assess and explain this diversity, distribution, and abundance of marine life in the oceans.

The first systematic effort to map the marine biosphere had resulted in the discovery of a quarter of a million new species, and 50 new marine species are being localised every week, of which are fish.

Since report a year ago, there has been a tremendous increase in our oceans. For example, 80000 specimens were recorded in just one survey over the relatively small area of the Mid-

Atlantic Ridge. However, enormous areas of the world's oceans have yet to be evaluated.

InCoML'slatest progress report it is stated that some 13000 new marine species have been disperhaps only two or three covered in the past vear. Most of our present CoML's last knowledge comes from the first 100 m and we know relatively very little about what lies deeper. knowledge of life in the If a fish is caught below 2000 m the chance of it being a new species is 50 times more likely.

From information gath- CoML. ered by a number of

means, such as specimens catalogued and counted from trawls, or tagged and tracked organisms, some idea as to how life operates in the depths is now starting to emerge. Thousands of meters below the surface there appears to be a large scale circulation of concentrated life.

Our knowledge of life in the oceans seems set to be increased in a radical way in the next few years. We look forward to further reports from



New life forms found in New Zealand deep sea volcanos

the first deep-sea exploration of underwater volcanos near New Zealand claim to have discovered new species of life-forms.

Scientists and marine biologists from Geological and Nuclear Sciences Ltd (GNS), led by Dr Cornel de Ronde, conducted the first ever tonnes of metal. Fluids at probe of the Brothers volcano, situated at a depth of 1800 m some 400 km northeast of White Island.

The 18-day expedition was conducted in a Japanese-operated Shinkai 6500 submersible, in association with the Japan Agency for Marine-Earth Science and Technology. It involved four 8-hour dives had been recorded in at two sites, in which New Zealand territorial

Scientists carrying out the scientists collected geological and marine life samples, including colonies of thermophile micro-organisms, for furin New Zealand.

> It was reported that scores of chimneys were seen, some of which were six metres tall, each containing thousands of 300°C were flowing out of chimneys at one of the sites, forming dense black plumes, Iron, copper, lead and zinc were present among the minerals in the chimneys. Biological samples taken included shrimp, scale worms, crabs, eelfish, limpets, and tube worms, the latter being the first time the species

waters.

Dr. de Ronde and his colleagues believe that up to 30 percent of the creatures they have ther analysis and study collected for study are unknown, and that they may have future potential applications in pharmaceuticals, bio-remediation of contaminated sites, and biomining.

The Japan Agency for Marine-Earth Science and Technology, which is owned by the Japanese government, paid most of the costs of the expedition.









New Museum to preserve Great Lakes' treasures

Building has now commenced on a visitors' center at the Thunder Bay **National Marine Sanctuary and** Underwater Preserve, near Alpena, Michigan.

Sanctuary and Underwater Preserve (NMS/UP) encompasses 448 square miles of northwest Lake Huron, off the northeast coast of Michigan's Lower Peninsula. The landward boundary of the sanctuary/ preserve is marked by the northern and southern limits of Alpena County, and the sanctuary/preserve extends east from the lakeshore to longitude 83 degrees west. The largest city in the vicinity is Alpena.

Sanctuary and Underwater Preserve was established in 2000 to protect an estimated 200 historically significant shipwrecks, ranging from 19th-century wooden side-



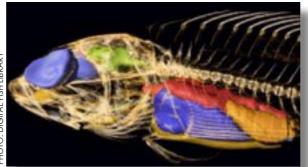
wheelers to 20th-century steel-hulled steamers. It is one of 13 national marine sanctuaries that encompass more than 150,000 square miles of ocean and Great Lakes natural and cultural resources.

The center is located in a former paper mill undergoing renovations. The 20,000-The Thunder Bay National Marine square-foot facility will preserve and highlight the maritime heritage of the Great Lakes and the shipwrecks of Lake Huron's Thunder Bay, as well as doubling as a research site. It will feature a discovery center with more than 8,000 square feet of exhibits on the Great Lakes, shipwrecks, archaeology and maritime history. The center will also have an auditorium for showing films and live video feeds from Thunder Bay shipwrecks, an archaeo-The Thunder Bay National Marine logical conservation laboratory and an education resource room. In addition, the laboratories, archives, dockage for research vessels, and a field station for visiting scientists will make the center a regional research facility, not just for historians and archaeologists, but also for other scientists working to ensure the health of the Great Lakes.

> The center is expected to draw 70,000 visitors a year.

You can help further the mission of the Thunder Bay National Marine Sanctuary and Underwater Preserve and all our national marine sanctuaries by supporting the National Marine Sanctuary Foundation!

Click on the logo



Proposal for the first digital fish library

Many of the things that make sharks such efficient killers, their their keen sense of smell, for example, are hidden from view. Studvina the internal anatomy of sharks has meant opening the animal up in laborious and destructive dissections. However, many specimens are simply too valuable to dissect, and little is known about them beyond photographs and basic scientific information.

But in a newly proposed project, Jeffrey Graham and other marine biologists from Scripps Institute of Oceanography have teamed up with radiologists to scan fish with MRI machines, high-tech diagnostic tools typically used in medicine. While conventional CT scans are more effective at imaging bones, magnetic resonance imaging creates detailed computer images of soft tissue, blood flow and brain activity, providing an unparalleled view inside the body.

The beauty of MRI is, it gives a fairly rapid detailed structural analysis, and you still have the specimen intact when you're done. That is critical to Scripps' vast and irreplaceable collection of marine organisms, which holds more than 2 million preserved specimens amassed over a century of exploration.

This new project, called the Digital Fish Library, aims to scan representatives of every one of the 482 families of fish known to science. The Marine Vertebrates Collection at Scripps holds specimens from 455 families.

The project's initial goal is to scan 1,000 specimens and place the three-dimensional images on a Web site accessible to researchers and students alike.

A preliminary model for the site can be found at www.digitalfishlibrary.org.

EXPLORATORY CORAL SEA

Scuba dive the Coral Sea and the Yongala Wreck UNLIMITED DIVING! (Approx. 30 Dives).

Combines the best of the Coral Sea, Yongala Wreck and Great Barrier Reef . A unique opportunity to explore remote rarely visited outer Great Barrier Reef sites. Expect the unexpected on this Exploratory Dive Liveaboard Expedition! Each live-aboard expedition will be different, Cruise 300 miles, experience 150 ft (45 m) underwater vizibility, Includes Yongala Wreck, Scuba Zoo and Flinders Reef complex.





- · Unlim diving/5night dives
- Live-aboard Spoilsport winner of 10 Rodales Reader's Choice Awards
- Superb cuisine, twin or double accommodation, tanks, weight belts
- · Combines Coral Sea, Scuba Zoo shark feed, Yongala Wreck and Great Barrier Reef
- . Complimentary Reef Ecology Certificate Course
- · Nitrox (EANx32) fills and instruction

Rodales Awards

- · Ten awards in categories:
- Favourite Pacific Liveaboards
- Best Dive Staff
- Most Environmentally sensitive
- · Liveaboard with the best food.



Departs: Tuesday at 8:00pm from Townsville

Check in 8pm at the Quarter Deck Marina, Townsville, Baggage left prior to 5pm at the Holiday Inn.

Returns: Townsville, Tuesday at 3.30pm

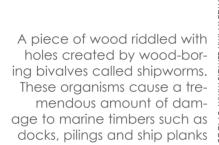




www.mikeball.com









Baltic archeological remains threatened by shipworm

Shipworm has entered the Baltic Sea, and if it continues to spread, it can destroy irreplaceable shipwrecks and other marine archeological remains along the coast of Sweden, according to professor of marine archeology Carl Olof Cederlund, Stockholm.

Prof. Cederlund is the Swedish representative in an EU project that has now determined the spread of shipworm to the Baltic large wooden vessels for the first time.

The three-year EU project is called Monitoring, Safeguarding and Visualizing North European Shipwreck Sites, abbreviated MoSS. It is organized and executed by partners in Finland, Sweden, Denmark, the Netherlands, the United Kingdom, and Germany.

The six project partners have now report- on the steam wheeled on the protection and preservation of

underwater cultural environments, primarily well-preserved shipwrecks in northern Europe. One of the wrecks is the Dutch snaubrigg Vrouw Maria, which sank in the preserved, with its rigging intact. Although a kogg from the 13th century off the German Baltic coast has been. Scientists have established that the wreck has been extensively damaged by shipworm, Teredo

Because the Baltic has previously been

free of of shipworm it was possible to find the Wasa and other in excellent condition after centuries at the bottom. It is not yet known how shipworm has managed to enter the Baltic.

In Sweden, the EU project has focused E. Nordevall

launched in 1837, which sank in 1856. It lies intact today, at the bottom of Lake Vättern. The E. Nordevall played a central role in the discussion about, and the devel-Finnish archipelago in 1771. It is still fully opment of, methods for bringing old shipwrecks back to life. One way of making it has not yet been attacked by shipworm, a well-preserved shipwreck of advanced age available to the general public, is to build a full-scale model of it, and so a replica is now being built of the E. Nordevall. The aim is to ply the routes of the original ship with the replica, carrying passengers.

It might also be possible to display the

vessel at the bottom of the lake to the public. Prof. Cederlund thought it possible that modern digital technology could be used to transmit direct images of the ship from the bottom of the lake to a nearby museum.

The project Web page is: www.mossproject.com





Malaysia, a flowering economy and culture

Malaysia is a nation marching forward toward the future. Only in colorful Malaysia, do you get the opportunity to experience the full diversity of Asia all on one plate. Malayans, Chinese, Indians and other ethnic groups offer the visitor an unique experience with more places worth seeing than any other region on earth. Sounds, animal life, scents and tastes — experience the whole of Asia in Malaysia.













Main office: Kuala Lumpur Tel. +60.3 2615 8188 Fax: +60.3 2693 5884 www.malaysiatourism.net; www.tourism.gov.my



news

Edited by Michael Symes

Do seismic tests and sonar affect whales?

Royal Navy unveil new sonar by objects rather than emitting sonar

system The Royal Navy has unveiled pulses. The new technology had thus a new low-frequency sonar which, it is been billed as being whale and dolphinstated, will not injure sea mammals. The friendly, but tests have revealed it can still sonar detects the frequency of near- cause sea mammals to become disori-



HMS Somerset, Type 23, Duke Class Frigate


entated. It was stated by the Ministry of Defence that a full Environmental Impact Assessment had been carried out during the development of the new sonar, and that the initial results had not produced any evidence that the sonar caused an impact on marine wildlife. However, the tests had shown that permanent damage could be caused to the hearing of sea mammals such as whales if they remain within 500 metres of the ship for 30 minutes while the sonar was being used.

Defence Minister Lord Bach has admitted that tests had shown that the sonar has the potential to be harmful to marine mammal. He said the new system would have to be switched off when whales and dolphins were detected nearby. and areas known to be natural habitats for the animals would be avoided by the warships.

Conservation aroups' concern

Wildlife conservation groups, however, have expressed concerns that the use of sonar in general leads to sea mammals such as whales and dolphins becoming disorientated, causing them to become beached.

The Whale and Dolphin Conservation Society think that the risks from powerful sonars to marine wildlife are currently unclear, but marine noise pollution has



Baleen whale. Engraving by G. Clerc-Rampal, 1913

the capacity to disturb, displace or even directly physically harm animals. Lowwidespread impacts that are also likely to Reef. be difficult to detect. Recent correlations between naval activities and strandings of deep-diving beaked whales is a significant concern that should be reviewed.

Europeans and the US push to 'compelling evidence' that high-intensity half sonar A resolution has been approved by the European Parliament. which calls on its twenty-five member states to stop deploying high-intensity Seismic halt urged for whales active naval sonar until more is known After several whale strandings near about the harm it inflicts on whales and other marine life. Although the resolution seismic tests carried out in oceans to does not require member navies to stop using 'active' sonar, it concludes that a stopped until the whale migration seagrowing body of research suggests that the widespread use of loud sonar has raised concerns about the impact of caused some whales and other animals underwater seismic testing on marine life to beach themselves.

calling for the Federal Government to Zealand this week, (but see 'Mass whale suspend any intense ocean noise in Australian waters which has the potential to damage marine animals. Democrats leader Lyn Allison thinks the mass strand- nication, interference with their ability to ings should create enough concern for the Government to ban the use of highintensity naval sonar in Australian waters

until more research is completed. Senator Allison says her most immediate concern frequency noise, because of its ability is the naval exercises that will soon be to travel great distances, could cause carried out close to the Great Barrier

> In recent years mass whale strandings have followed naval sonar manoeuvres in Greece, the Virgin Islands, the Bahamas and the Canary Islands. And in July the International Whaling Commission found sonar was harming whales and leading to some mass strandings.

Australia recently, it was suggested that search for gas and oil should also be son had ended. Conservationists have after more than 150 whales and dolphins The US Senate has also passed a motion died in strandings in Tasmania and New beachings in Tasmania'). Cetaceans may experience gross damage to ears, damage to body tissue, masking of commuacoustically interpret their environment, and also interference with food finding.







Mass Stranding of Pilot whales, Sandy Cape, Tasmania

Mass whale beachings in Tasmania

Tasmania is notorious for whale mass strandings, with pilot whales and sperm whales regular victims. About a year ago, 110 long-finned pilot whales and 20 bottlenose dolphins died on a beach in Tasmania's far south-west. And in June, 2004, four sperm whales died on a beach near Strahan.

The biggest recorded mass stranding involved 1000 pilot whales on the Chatham Islands in 1918, and the biggest in more recent years affected 450 of the same species on Great Barrier Island in 1985. An average of 80 to 85 pilot whales are stranded on New Zealand coasts alone every year, and there was usually about one mass stranding a year.

More recently there have been two mass strandings of pilot whales at opposite ends of Tasmania when more than 116 whales and bottle-nosed dolphins became stranded at King Island, and the day after at Maria Island. And in New Zealand, 55 pilot whales from a pod of 73 have died on the Coromandel Peninsula.

What causes mass strandings?

Winds theory An analysis of more than 300 strandings in the region over the past 80 years reveals that a disproportionate number of whales and dolphins beached themselves every 10 to 12 years. University of Tasmania scientists therefore predicted that whale strandings were more likely as the predominant west winds over the Southern Ocean increased in strength on a roughly decadal cycle, with the winds bringing colder, more nutrient-rich

waters. More fish came to waters around Tasmania, drawing deep ocean dwellers, such as pilot whales, closer to shore in search of prey. A noticeable peak in strandings is linked to the winds, so it is expected that that these events could occur for the next year or so.

Man-made causes

The appearance of a naval fleet in nearby waters has also raised concerns about a possible man-made cause. A spokesman was unaware if high power active sonar was in use by any of the ships, but said that anyway no scientifically demonstrable link had been found between Australian sonar and stranding of whales. However, research into the effects of military sonar technology and seismic activity was important, because there was evidence that these activities affected marine life. Yet we have little idea on how whales use sound to navigate.

Mass strandings in Tasmania nearly always involved pilot whales who live off the continental shelf and rarely goes close to shore. Unlike baleen whales, such as humpbacks, pilot whales used echo location to navigate which would provide poor navigation on shallow, sloping beaches.

But do these theories miss the mark?

Records show that whales have been stranding in Tasmania for more than 100 years, long before plastics, pollution, seismic testing or military sonar technology. This would suggest that the current theories miss the mark, and that the strandings could be due to the whales themselves.

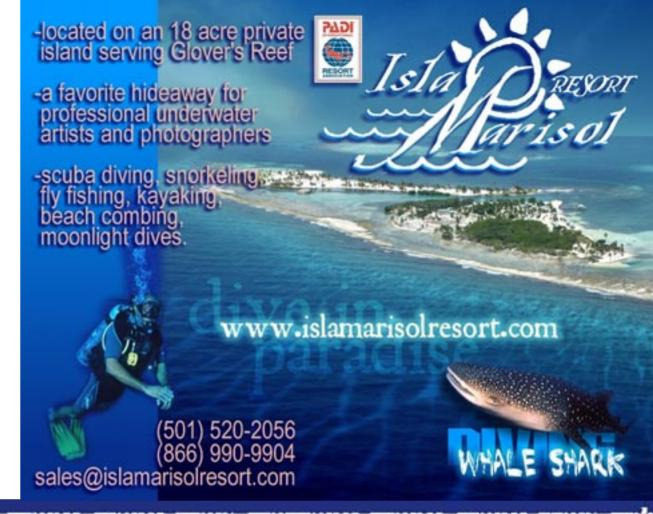
It several cases it has been found that

stranded whales form part of same family. Tissue samples from the pilot whales that died on the beach at Opoutere indicate that they may all have been members of a single family. Furthermore, samples taken from another mass stranding on Stewart Island last year, found that almost all the animals were related through the maternal line.

It is believed that the family groups might come ashore to help family members in distress. If an animal gets in trouble

it will call for help and other animals will come round and support it. Therefore, a single pilot whale getting stuck in the sand might be enough to bring the whole family to its aid, stranding all of them. They could have been chasing prey when they became disoriented, or they might have been pursued by such predators as killer whales. Often whales are also trapped in the hooked corners of long beaches by falling

So, it seems that, until we have a much better understanding of how whales navigate, we cannot really resolve the question of why mass whale strandings occur. To help, visit: www.wild-caretas.org.au

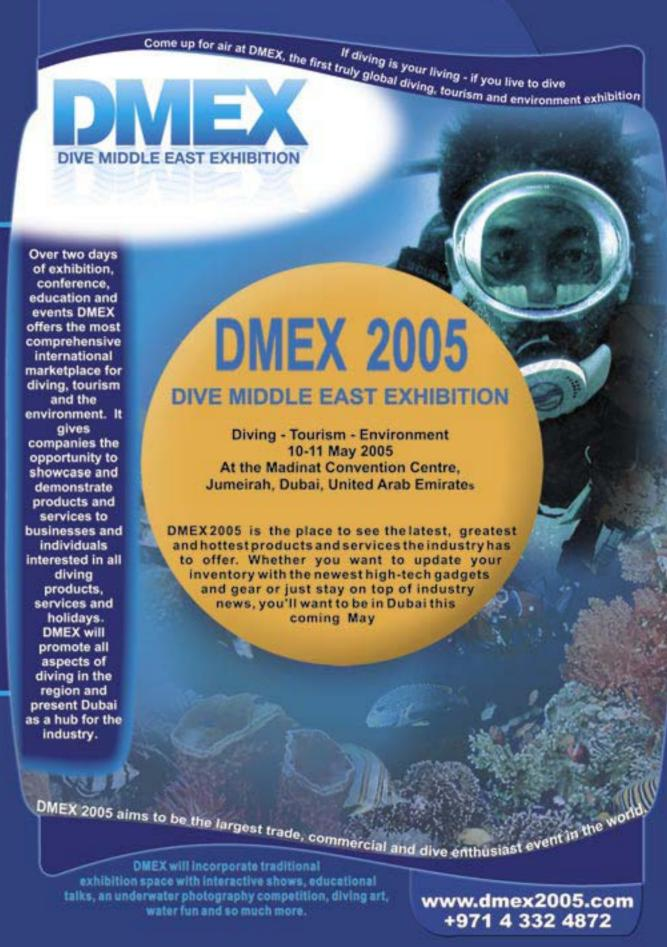






16 X-RAY MAG: 3: 2005 EDITORIAL FEATURES TRAVEL EQUIPMENT & NEWS ECOLOGY PROFILES PORTFOLIO CLASSIFIE





17 X-RAY MAG: 3: 2005 EDITORIAL FEATURES TRAVEL EQUIPMENT & NEWS ECOLOGY PROFILES PORTFOLIO CLASSIFIED

news

Edited by Michael Symes

Triumph & Tragedy at Boesmansgat

Record-breaking diver dies under recovery attempt at 271m





January 2005, tragedy: David Shaw dies under attempt to recover body of another diver

October 2004, triumph: Verna van Schaik, first woman to dive 221 m on open circuit

Boesmansgat in Northern Cape province, South Africa, is the largest natural cavern of its kind in the Southern Hemisphere. It is an ancient watering hole for Bushmen roaming the Kalahri Desert. It is one of the most famous inland diving spots, attracting divers from far and wide, where many dive records have been made. But the many record attempts have not been without their victims, for

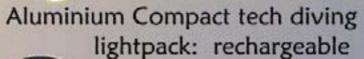
Boesmansgat poses the ultimate challenge to scuba divers. At Boesmansgat in October 2004, Verna van Schaik, from Gauteng, became the first woman to dive 221 meters on an open circuit scuba. She established a world record in speleological diving for women as well as altitude dive. The long ascent back to the surface required 40 decompression stops that totalled five hours and 27 minutes.

Macabre find Three days later, Dave Shaw, an Australian deep-water diver, set a new deep water record at the same place. He reached a depth of 271 meters in a nine-and-a-half hour dive, using rebreather equipment. The previous world record for a dive of this nature, using rebreather equipment, was 242 meters.

The depth reached would have been greater, but Shaw

Compact DX6 Advance









Compact long isun than Option Isun balb bend eny metatence



Ocean Pro

E-mail: cdc@email.dk

is distributed worldwide exclusively by:

CDC Products Denmark
Krusemyntevej 4. DK-9400 Nørresundby.
Phone: +45 98 174166 Fax:+45 98 192276

enmark

Technicall data:

Tension (volts): 6 Volt
Current (Amp/h: 9 Amp
Power (Watt): 20 W
Burn Time: 2.70 H

Reflector Dia: 51 mm Bulb (Degrees): 12 Color Temp.(Kelvin) 3200

Weight in air: 2300 gr Weight in water: 1900 gr

Lamp dimensions:

Pack dim: Ø42 x 320 mm Light on/off in light head Batteri type: NIMH

Charging time(min) 10H

Description:

Lamp head made of aluminium machined in high precision, and double coated, oring sealed in front of lamp, and double sealed in back on the plug, light turn on /off just turn plug. charging of batteripack, on end of lamphead plug.

Batteri pack, made of aluminium double coated, and all plug ends are double seald.

Light system are waterprove to 220 meter.

Charger and plastic box included.



X-RAY MAG: 3: 2005 EDITORIAL FEATURES TRAVEL EQUIPMENT & NEWS ECOLOGY PROFILES PORTFOLIO CLASSIFIE



Verna van Schaik and Dave Shaw were members of the same group, . www.xtremedream.org

abandoned his attempt to dive deeper when he apparently found the skeletal remains of Deon Drever, a diver who died in the cavern in 1994. The remains were lying on the uneven bottom of the cave, with the diving mask and fins still in place. The cylinders had been trapped in the mud, so he could not lift the skeleton in the diving suit. As he was already one minute over his maximum bottom time, he tied off his reel to the remains so that they could be found again, and began his ascent.

Dreyer disappeared in December 1994 while being part of a support crew for SA Cave Diving Association divers whose target was to dive 150 meters. On the way back up, at between 50



Dave Shaw, the pilot Photo from his own homepage

X-RAY MAG: 3: 2005

to 60 meters, Dreyer is thought to have experienced deep-water blackout, and thereafter, dropped fast to the bottom without any chance of rescue.

Recovery of Dreyer's remains

A recovery of the remains of Deon Dreyer was to be carried out in January by Dave Shaw himself – an intimidating and dangerous task under any circumstance. A special block-and-tackle had been constructed to bring Dreyer's remains and cylinders to the surface. Shaw would have only five minutes at the bottom to cut the two cylinders and heavy battery pack from Dreyer's diving suit. These would then be recovered by attaching them to a steel cable and hoisting them to the surface. A team of eight technical divers and two police officers would assist in bringing Dreyer's body to the surface. It was intended that Shaw would bring the skeleton in the diving suit to a depth of 150 meters where three other divers would then bring it to the entrance of the cave.

After a meticulous planning of safety measures, Shaw began his descent at 6:15 am on the 8th of January. To provide a record of the recovery mission, Shaw mounted a video camera on his helmet. He took only ten minutes, half the planned time, to descend the 271 metres, to reach Dreyer's remains.

A second diver, Don Shirley, followed some 13 minutes later, having expected that Shaw would have cut Dreyer from his tanks, placed his remains in a body bag and started his ascent. However, there appeared to be no indication that Shaw had



Dave Shaw, the diver Photo from his own homepage

commenced his ascent, and there were no indications, either, that he was in any trouble. So, Shirley continued down to 250 metres to look for Shaw. At around 20 metres from Shaw's lights, the computers controlling Shirley's breathing equipment appear to have imploded. Beginning to suffer from decompression sickness, he had to return to the surface and was placed in a decompression chamber.

A body bag should have appeared after about 80 minutes. After waiting a further ten minutes, a second support diver, Peter Herbst, who had not found Shirley at the pre-arranged 80 meter mark, descended to the 120 meter mark, where Shirley informed him that Shaw was not coming back up.

Later, divers retrieved equipment

left behind by Shaw, and when the line attached to Drever was pulled up, both bodies appeared some 20 metres beneath the surface. It seems that Shaw had became entangled in the nylon line he had attached to Dreyer's remains. Under normal circumstances, an experienced diver could easily have cut himself free, but the effort required to do so at 271 meters may have proved too much.

The video footage shot by Dave Shaw indicates that he was dead about 25 minutes after he had entered the cave.

Postmortems on divers' bodies


The bodies of Dave Shaw and Deon Drever have been taken to the state mortuary in Bloemfontein for postmortem examinations. It was stated that the results of these postmortems could be available in a week to ten days.

In addition to the postmortems, the cylinders and battery of Dreyer's equipment will be examined to establish if he died due to equipment failure.

Post Scriptum:

The post mortem concluded that an excessive build-up of carbon dioxide caused the black-out and death of Dave Shaw. Shaw's equipment was also inspected, and his gas mixtures analysed. Footage from Shaw's video camera showed that Shaw started work to free Dreyer's body, but aborted the effort when he had not succeeded after six minutes. During ascent he became entangled in the line used to mark the body, and while attempting to free himself, his breathing became increasingly laboured before stopping about 22 minutes into the dive.

sequently became entangled in the surface, at a depth of 264 meters. As line previously used to mark the body. he had enough gas reserves, the ques-In the ensuing effort to free himself, he tion is - why? The evidence suggests succumbed to the combined effects that David suffocated. Overfilling of of carbon dioxide build-up and nitro- his rebreather appears to have pre-



THE STORY OF BUSHMAN'S CAVE

Boesmansgat, or Bushman's Cave, is a natural dolomite freshwater sink hole of magnificent proportions. It lies on Mount Carmel farm, 55 km south of Kuruman, on the road to Daniëlskuil and Kimberley, in Northern Cape Province, South Africa.

Upon arrival for the first time, visitors are impressed by the spectacular sight of the sink hole from approximately 70 metres above. The top of the sink hole is about 100 metres in diameter. From the top, the water appears to be green and not very diveable, but when one reaches the water's edge, the water turns out to be crystal clear under the canopy of green weed. Aquatic cave amphipods and other interesting creatures are found both in and out of the water. No light penetrates its mysterious depths.


The sink hole is potentially dangerous, and should only be dived by experienced divers with some caving and sink hole experience.

IANTD, South Africa writes:

David successfully reached his objective, but was unable to recover the body of Deon Dreyer at the bottom of Bushman's Gat due to a number of unforeseen practical factors. He appropriately aborted the attempt

gen narcosis. It is certain that David vented him from exhaling properly. died due to drowning after a loss of consciousness underwater, approxi- The statement in its entirety can be read at 6 minutes – as planned – but sub- mately 22 minutes after leaving the at http://www.iantd.co.za/home.html.

EQUIPMENT & NEWS




or most divers, Malaysian diving means The island of Sipadan off Sabah in Borneo — even novices tend to get that glazed look on their faces when the word "Sipadan" is uttered. Sipadan is still a true gem, but the environmental restraints, which always meant that the island had limited space to offer, have recently been increased. Authorities have forced a number of dive operators to vacate their structures on the island. Sipadan, Mabul and Layang Layang are all famous names, but maybe the time has come to take a further look at what Maylasia has to offer? Aside from so many new dive sites just waiting to be discovered, there are also an incredible amount of exciting adventures above water. This country boasts cultural and natural riches like few other territories.

While this magazine may be primarily for divers by divers, diving is not just diving anymore. It would be gross negligence not to take at least a brief look at a few of the cultural and land excursions that can be conveniently and easily included in a dive trip to the region. Be it her dense, mysterious rainforests once haunted by head-hunters and now the home of proboscis monkeys, hornbills and of course orang-utans, or the exciting, dynamic capital of Kuala Lumpur, where modernity rubs shoulders with tradition and where you can shop till you drop before exploring the vibrant restaurant scene, or the white sand-fringed resort islands of Penang, Langkawi and Pangkor, with villas built on stilts over the water in the manner of a traditional Malay fishing village — all over Malaysia you'll find coral reefs, tropical jungles and friendly locals who speak English as well as Malay. Borneo is also home to Mount Kinabulu, the region's highest summit.


In this way, Malaysia can be likened to a treasure trove of adventures. Some gems are already found and polished while others are still waiting to be discovered. It is so hard to choose — there are so many good dive operators in the area that it is impossible to be equally fair to everyone who deserves an overview here.







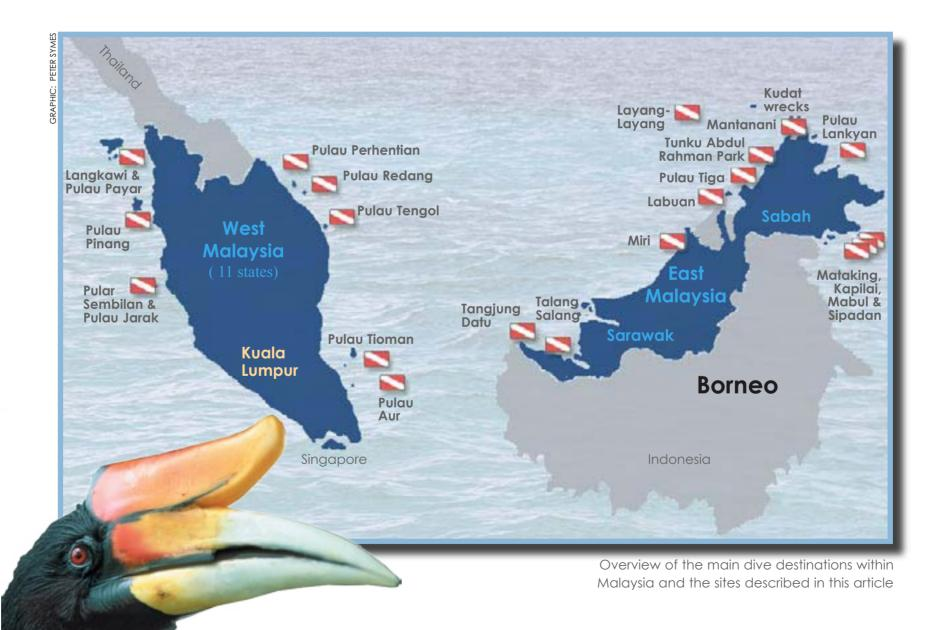
Pitcher Plants



Sunset at Tanjung Rhu River, LangKawi



Details of decoration on fishing boat



Kuala Lumpur at night



Orang-Utan in the Sepilok reserve

HOTO: 'MALAYSIA'

Glimpses of Malaysia

The West Coast



- 1. Langakawi & Pulau Payar
- 2. Pulau Penang
- Sembilan Islands and Pulau Jarak

TOP: Ghost pipefish
INSET: Langkawi village shops
RIGHT: Diving in Malaysia

Langkawi & Pulau Payar

Langkawi, a cluster of 99 islands separated from mainland Malaysia by the Straits of Malacca, is a district of the state of Kedah in Northern Malaysia and lies approximately 51 km west of Kedah. Only four of the 99 islands are inhabited — Pulau Langkawi (the main island), Pulau Tuba, Pulau Rebak and Pulau Dayang Bunting.

Langkawi is a duty-free shopping haven offering an attractive range of local and imported goods for those with a yen, dollar or euro for shopping. Since Langkawi is an island, it is surrounded by beautiful beaches and also

Malaysia's west coast.
The park is comprised
of four uninhabited islands:
Payar, Lembu, Kaca and
Segantang, which make

up Malaysia's oldest Marine Park sanctuary, have been protected since 1985. The park has been called a shining example of how proper conservation, good management and the promotion of eco-tourism can safeguard a healthy environment for future generations.


At Pulau Payar, the largest of the four islands, you will find the Marine Park Centre which was set up and operated by the Fisheries Department. If you are not into water activities, check out the two hiking trails that have been constructed to enable visitors to explore and enjoy breathtaking views of the surrounding sea and beyond.

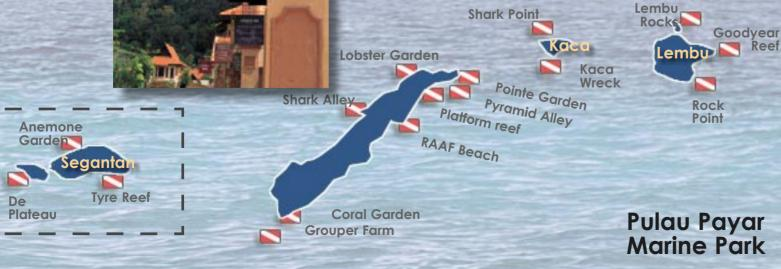
The waters of Pulau Payar have an additional attraction: artificial reefs built from tires, concrete blocks and old boats, which over the years have developed into mature reefs that are teeming with

marine life. Studies by the 'World Wide Fund for Nature' (WWF) showed diverse marine life including 36 genera of hard corals, 92 other marine invertebrates and 45 genera of fish.

32°C and water temperature 28-30°C all year round.
The best diving season on the west coast is from October-November to January-February, exactly the opposite to the east coast where the season starts again in March.

Malaysia has a tropical climate with an average of





many other smaller islands.

attraction. The most popular

are Pantai Cenana, Burau

Pantai Cenang is the more

can swim, water ski, jet ski,

beach hangouts in Langkawi

Bay and Pantai Tanjung Rhu.

happening place where you

do some sailing, boating and

other water activities. Burau

Bay and Pantai Tanjung Rhu

have a more relaxed pace.

nearby Pulau Payar Marine

and 32 nautical miles north

of Pulau Pinang, that holds

These islands, famous for the

varied and colourful marine

life that they support, offer the best diving on Peninsular

south of Langkawi Island

the greatest attractions.

Park, about 19 nautical miles

Dive-wise, however, it is the

And you can guess that

the beaches are a huae



22 X-RAY MAG : 3 : 2005 EDITORIAL FEATURES TRAVEL EQUIPMENT & NEWS ECOLOGY PROFILES PORTFOLIO CLASSIF

The northern section of the Straits of Malacca, which is one of the world's busiest shipping channels, may have had its draught altered significantly due to the tsunami that hit Asia on the 26th of December 2004. according to a report in the shipping journal, Portsworld. Water depths in parts of the Straits of Malacca could have dropped from 4000 feet (1333 m) before the quake to as low as 100 feet (33 m) and thousands of navigational aides, such as

buoys held in place by mushroom-shaped anchors have been carried off to new locations. Old shipwrecks marked on charts had been relocated, joined by new wrecks that would have to be salvaged, moved or charted.

A SONDE

Sembilan Islands

& Pulau Jarak Further south. near Lumut lies Pulau Sembilan. The dive sites here are generally more challenging due to the currents and sometimes the visibility is not more than 2-3 metres. Diving depth ranges from 5 m to 40 m. White Rock, which is characterised by a lighthouse, has steep walls to 40 m, where aroupers and snappers sleep in the crevices and under overhangs. In the open water, it is not unusual to see barracuda. jacks and other big pelagic species.

Around Saga, Lalang, Rumbia and Buluh, one finds nice reefs with lots of table corals and brain corals as well as tentacle corals. Around the orange daisy corals, it is common to see big schools of damselfish. It is also a good site for coral scallops and nudibranches. Among the prevalent species of fish, we find parrotfish, angelfish, pufferfish, lionfish and moray eels.



Right in the middle of the straits, 40 miles (64 km) off Pulau Pangkor, lies Pulau Jarak, a small uninhabited island that has better underwater visibility due to its remoteness. Dolphins and sailfish have been sighted here, but beyond that there are probably well-kept secrets unknown to everyone but the most hardcore divers.

Divers would do well to exploring this archipelago. The dive season is busy from November through March, since one can't dive at all on the east coast during that time. The diving is easy with a maximum depth of 15-20 m in the interesting areas, whereas in the deeper parts, there is mostly sandy bottom. There is one submerged reef off Jarak at about 25 m depth, however the currents can be quite strong there.



Western Malaysia & the Tsunami

Langakawi, the Malaysian area closest to the epicentre and the hardest hit towns in Thailand, reported on

January 2, 2005, that the wave that hit Langkawi was not a tsunami, but a 'shadow wave' - a normal wave caused by the tsunami that passed to the north and hit the cost of Thailand hundreds of kilometers away. The Indonesian mainland stood between

the quake center and Langkawi, effectively providing shelter from the huge waves that caused havoc in Thailand and other countries. The wave that reached Langkawi was very weak. The impact of the tsunami that struck Penang was also minimal.

Glimpses of Malaysia

However, official records showed that 31 people in Penang drowned after tidal waves hit the coastal areas.

The Malaysian Association of Hotels reported that there was no damage to the hotels and their surrounding areas and facilities, except to the

beach front, which needed cleaning of debris. There were no casualties of foreign tourists reported. The situation is back to normal as all hotels are operating as usual. Tourist attractions are not affected. Fortunately, it's business as usual in Penang.



X-RAY MAG: 3: 2005 EDITORIAL FEATURES TRAVEL EQUIPMENT & NEWS ECOLOGY PROFILES PORTFOLIO CLASSIFII

The East Coast



- 4. Perhentian Islands
- 5. Redang Islands
- 6. Pulau Tangol
- 7. Pulau Tioman
- 8. Pulau Aur

The three most popular destinations of the East Coast are the Perhentian Islands, the Redang Archipelago and Tioman Island.

The East Coast Peninsular Malaysia's east coast is often quoted as the real Malaysia. A collection of fishing villages, beaches and picturesque islands and, with little industry to pollute its waters, it offers great diving. For a long time, these islands were a secret of divers.

Later, the exclusive resorts moved into the area. As a result, a 45 km stretch of the Terengganu coastline — including Pulau Redang and its neighbouring islands, Pulau Pinang, Pulau Lima, Pulau Ekor Tebu, Pulau Lang Tengah, Pulau Perhentian Besar, Pulau Perhentian Kecil, Pulau Susu Dara and Pulau Kapas — was declared a Marine National Park in 1991 in order to protect the area.

The reserve is an attempt to preserve the wonders that are found here, and to reverse some of the damage wrought by resort construction and over fishing. Snorkelling is restricted to certain areas, and the Malaysian Department of Fisheries is busy building artificial reefs.

The Perhentian Islands have a relaxed diving atmosphere in an idyllic, laid-back setting. They consist of two main islands — Perhentian Besar (Big Stopover Island) and Perhentian Kecil (Small Stopover Island) plus several small rocks and islets to the north-west, the latter giving the best diving. Most tourist accommodation is on Perhentian Besar. Due to the annual monsoon, the islands are

virtually inaccessible from November to January. Dive sites are very varied, from current-swept rocks close to the Perhentians and Bidona, to gentle slopes covered with sea anemones around Redana, to underwater mounds in Lang Tengah. All these places also have excellent house reefs that are good for night dives or

snorkeling.

of Malay

The underwater topography usually consists of jumbles of boulders that form caves, crevices and tunnels carpeted with soft corals. In this shallow, warm water, the growth of marine life is prolific. While the visibility in these waters is generally excellent, extending up to 30 metres in fine weather conditions, a combination of tides and an overnight

rainstorm may stir up the sea floor resulting in less than optimal visibility.

Among the many varieties of marine life, regular encounters include Jacks, Yellowtail, Giant Clams, Triggerfish, Puffers, Spotted Porcupinefish, Blue and Yellow Fusiliers, Pencilfish, and huge Lionfish - that's not forgeting the myriads of tiny silver cardinalfish that jet around

Giant clam Pulau Kerengga Besar, a steep volcanic island that rises sharply out of the sea, appears to be home to various species of rays. Stingrays can be found resting on the ocean bottom or winging gracefully past with manta Rays hovering overhead. Harp corals, nudibranchs and featherstars are common. Deeper down, there are fields of stony corals and barrel sponges covered with alabaster sea

Pulau Lang Tengah Island lies in the middle of the Marine Park sanctuary. Here, we find crystal-clear water, pristine beaches and untouched tropical jungle as well as a coastline of arresting beauty with white sandy beaches.

A map of a few of the many dive

LEFT: Soft coral and seashell







X-RAY MAG: 3:2005 **FEATURES**



The Redang Archipelago consists day excursion and overnight destinations on her seaward side has one of the best dive spots in the world.

are home to over 55 of corals, 100 species fish as well as 52 genera of stony corals, including the laraest boulder coral in this half of the country.

Fish to look out for are snappers, jacks, rabbitfish, silver barracudas, clownfish, triagerfish and parrotfish. Turtles are a common sight and you may also spot the occasional cuttlefish, squid and eagle ray. Featherstars, hydroids, black coral, anemones, sea fans and sponges dominate the reefs of Redang. For macro-lovers, there are also nudibranchs, mantis

> * PULAU REDANG, PULAU PINANG, PULAU LING, PULAU EKOR TEBU, PULAU KERENGGA BESAR , PULAU KERENGGA KECIL, PULAU PAKU BESAR, PULAU PAKU KECIL AND PULAU LIMA.

shrimps and occasional Spanish dancers. Green and hawksbill turtles are common. Reef fish are plentiful, and pelagic species, including manta rays and whalesharks, are frequently encountered.

The Redana Archipelago's Big Seamount is considered by many to be the most spectacular dive site in peninsular Malaysia. Lying 50 m north of the island of Lima, it rises from 30 m to within 10 m of the surface and is covered in anemones, gorgonians, tunicates, hard encrusting corals and soft tree corals, with boulder coral, lettuce coral, staghorn coral and acropora table corals.

Pulau Kapas (Kapas Island) World War II shipwreck and its neighbouring island, located five nautical miles Pulau Gemia, are two popular offshore. The outer reefs

of the island of Redang, the much smaller for locals and foreign tourists seeking a good dive sites as well. Its island of Pinana and seven tiny islets.* quick gateway, as the island is just four shallow water makes it an This group of islands and a marine park nautical miles from Marang, Kapas also ideal training ground for established in 1985 boasts white sandy seems to have become the refuge of divers. Thai fishing boats beaches, crystal-clear water and spec- those who want to avoid the Perhentian caught on illegal entry in tacular coral reefs, which are among the crowd. Places to stay range from camp- Terengganu waters are richest in the country, making the area ing sites to dormitories to island resorts with also sunk here as artificial en suite facilities. The only thing that never The reefs of the Redang Archipelago changes on this island is the constant

genera number of backpackers arriving

and departing each day. The





ABOVE: Malaysian seafood. RIGHT: Diving in Malaysia

reefs. It has good marine life and coral despite being located so close to the mainland. Fish

iacks, silver barracudas, triggerfish, clownfish and parrotfish. You may also spot sea turtles, sauid, cuttlefish and rays. The reefs here are home to featherstars, hydroids, black coral, anemones, sea fans and sponges as well as manta shrimp, nudibranchs and the occasional Spanish dancer. During the months of April to August, green and hawksbill turtles come onshore to lav eggs. Pulau Kapas has also that populate the become a popular place area include snap- for squid fishing especialrabbitfish, ly in the month of June.

tine coral formations and a number of submerged rocks with excellent coral growths. The deep waters surrounding the island offer good visibility especially during the months of April until June. Marine life that can be seen here includes sharks, rays, nudibranch and a wide vari-50 hectors in size and is one of ety of hard and soft coral. Before being declared a marine park, islands off peninsular Malaysia's Pulau Tenggol was a favourite hunting ground for spear-fishermen, par-

Glimpses of Malaysia



The Tenggol group of **islands** is the most southerly of Terenaganu's Marine Parks. It consists of Pulau Tenggol, Pulau Nyireh, Tokona Timur, Tokona Talana, Tokona Buruna and Tokong Kemudi. The main island, Pulau Tenggol, is about the most beautiful and serene

east coast. It is also famous for its spectacular rocky cliffs that offer ticularly for snappers and groupers. many excellent dive sites of pris-

X-RAY MAG: 3: 2005



Sepoy

Jahat Tioman

most developed of the 64 volcanic islands in the Seri Buat archipelago that make up the Pahana Marine Parks. In 1958, Pulau Tioman was chosen to be James Michener's fictitious Bali Hai for the filming of the Hollywood classic, "South Pacific." Since then, Pulau Tioman, which is easily accessible by air or boat, became a popular tourist attraction especially among underwater explorers.

The Tioman Marine Park is zoned as a sanctuary for the coral reef community and the shallow, still waters near Tioman, such as at the sites of Pirate Reef and Renggis Island, are perfect for training the less experienced diver. Further out to sea, the Tioman Island dive sites such as Chebeh and Tiger Reef, are set in deeper waters where you may encounter challenging currents and also

the chance to see larger species.

There is plenty of coral circling most of the island including alyconarian soft corals and multi-colored staghorn coral. You will most likely run into all the usual reef life, the most numerous of which being parrotfish and butterflyfish. The best diving is around the small islets and rocks to the west and north-west where an incredible variety of angelfish and butterflyfish can be found. The water is clear to a depth of about 30 metres. Turtles and cuttlefish laying eggs are common in July and August.

There are some other islands off the east coast that have good diving but are less visited. Dive sites also include over a dozen wrecks — mainly scuttled wooden-hulled fishing trawlers. Even

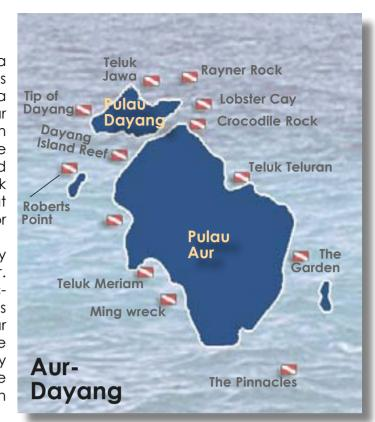
Tioman is the largest and big wreck fans and technical divers will enjoy Tioman as there are several South China Sea wrecks in the area. These Second World War treasures — including the Prince of Wales, the Repulse, Varella and various submarines and battleships — lie all around Tioman, normally at a depth of 40 m

> **Pulau Aur** is located 65 km east of Mersing on the east coast of Johor. Together with surrounding islands Pulau Dayang, Pulau Lang and Pulau Pinang, it makes up for about half of Johor Marine park. The blue waters here are deeper than around the inner islands.

Due to its remoteness from the mainland, visibility is excellent and sightings of big pelagics are common. However,

cost of boat rentals is high and scuba diving has been possible only in groups pre-arranged by dive shops in Kuala Lumpur and Singapore. Spectacular dive sites include Teluk Teluran with large undulating corals — which are home to various octopuses, crabs and moray eels — the Mina dynasty wreck at Teluk Mariam and the wall diving at Pulau Pinang, which is also good for drift divina.

Accommodation is available only on Pulau Dayang and Pulau Aur. Amenities are pretty basic as electricity to the rooms is limited and there is no hot running water. It is a popular getaway for divers based in Singapore for which reason it can be quite busy at weekends. However, you may have the island practically to yourself on weekdays.









Bahara 📉

EQUIPMENT & NEWS X-RAY MAG: 3: 2005 **FEATURES**

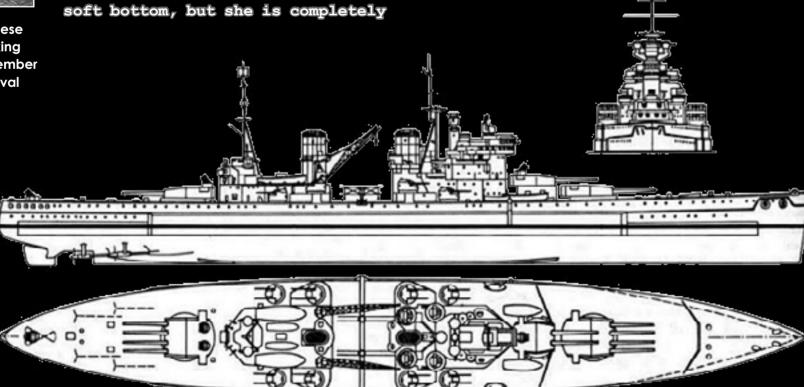
Prince of Wales and Repulse



Photo taken from Japanese aircraft showing the sinking of HMS Repulse on December 10. 1941. Source: US Naval Historical center

about 55 m of water, with the decks is that most 66-68 metres of water buried in the technical divers.

If you're into deep technical upside down. The bottom is silty diving, then 95 km off Kuantan and the visibility rarely good. lie the wrecks of two of the most Also two Dutch submarines and a powerful ships in the British British mine-sweeper found their Royal Navy from the second World final destination in the South War: The 35,000-ton battleship HMS China Sea after hitting the same Prince of Wales and the 32,000-ton mine field. The main difference battle cruiser HMS Repulse. The between Tioman and other World Repulse is on her starboard side in War II wreck diving destinations leaning at about a 30-35 degree around here are in deeper water angle. HMS Prince of Wales lies in and therefore only suitable for



The major Islamic events are connected with Ramadan, the ninth month of the Muslim calendar. The major Malaysian festival is Hari Raya Puasa, which marks the end of Ramadan with three days of joyful celebrations. Hari Raya Haji marks the successful completion of the haji (pilgrimage to Mecca)



with a two-day feast of cakes and sweets. Chinese New Year, in January or February, is welcomed with dances, parades and a lot of good cheer.

The festival of Thaipusam in late January is one of the most dramatic Hindu festivals during which devotees honour Lord Subramaniam with acts of amazing masochism — definitely not for the squeamish. In Kuala Lumpur, devotees march to nearby Batu Caves. In Penang, the event is celebrated at the Waterfall Temple.

The Kota Belud Tamu Besar is a huge tribal gathering held in May at Kota Belud near Kota Kinabalu in Sabah. It includes a massive market, traditional ceremonies, ornately decorated horsemen, medicine men and tribal handicrafts. A smaller tamu is held in Kota Belud every Sunday if you're not visiting during May.

Sarawak

Anemone garden




9. Tanjung Datu 10. Talang Salang 11. Miri

"Unlike reefs on the neighbouring state of Sabah and those of Indonesia and the Phillippines, which are consistently exploited by destructive blasts and cyanide fishing, Miris reefs are relatively pristine. There are no conspicuous signs of damage or impact from high sedimentation or illegal fishing indicating that the reefs of the Miri-Sibuti areas are among the last remaining ones in the world"

Michael Aw

Glimpses of Malaysia



guage is Malay.

groups have retained their cultur- Sarawak is easy. Ten national — the one metre wide Rafflesia. ber.

More than 30 ethnic groups Despite the fact that three quar-park also showcases a wide vari-their spectacular limestone cave Sarawak is around the Talang-live together harmoniously in ters of its landmass is still covered ety of vegetation found in Borneo formations. The famous limestone Talang islands, a marine turtle Sarawak, including 21 native eth- with the world's oldest tropical including carnivorous pitcher caves here include the world's sanctuary. The corals surrounding nic groups, Malay and Chinese. rainforests and latticed with riv- plants, sundews, bladderworts largest cave passage and the this island are remarkable in their Even with such diversity, individual ers and tributaries, travel around and the world's largest flower world's largest natural rock cham-variety. There's a colourful pal-

al identity, observing traditional parks scattered throughout the Miri, near the border with Brunei, customs and rituals on a day-to- state make for easy access to is the gateway to the north of Sarawak are not great dive around the Talang-Talang islands day basis. Tourists are welcome Sarawak's splendid natural treas- Sarawakandits spectacular nation- locations because of the shal- was, however, recently gazetted everywhere and the people are ures. Residents include the endem- all parks, rivers and highlands. Niah low waters and a number of as a national park. This change all very friendly. English is widely ic proboscis monkey, the famous and Gunung Mulu National Parks muddy and swampy estuar- has brought about some confusion spoken although the national lan- bearded pig, silver leaf monkeys in Northwest Sarawak are perhaps ies lying off the coastlines. as to how the public may enjoy and long-tailed macaques. The the best known in Sarawak with The best spot for diving in West the natural beauty, which is now

ette of fish, and the waters are Most of the waters around pleasant and very safe. The area



X-RAY MAG: 3: 2005 **FEATURES**





LEFT: The pilons of an oil rig make a good home for soft coral gardens and marine life which shelter there like this school of batfish

Atago Maru Wreck Tukau Drop Off Santak Point **Roberts Reef** Oil rigs Azam's Place Seafan Gardens Eve's Garden Batu Betals Anemone Garden Siwa Oil rigs Sunday Reef VHK Reef Siwa Reef Grouper Patch Tusan Reef Miri -Sarawak Sri Gadong Reef

heritage. At turtle nesting time, no marine traffic is allowed near the islands at all.

Satang is not as attractive as Talana-Talana. Visibility is not too good and the nearer you are to the mouth of Sarawak River, the cloudier the water gets. Off the rivermouth there is some

preserved as pat of the national wreck divina, but these dives are regarded as quite challenging. Also challenging are the waters around Tanjuna Datus, the rocky The underwater scenery around headland at the northwest cape of the great island of Borneo. Here, two ocean currents clash together creating underwater turbulence that can only be managed by experienced divers.

The artificial reefs at Talang-

Satana National Park were constructed for marine conservation using concrete reef balls. Since 1998, about one thousand reef balls have been deployed around the coast of Sarawak. This is the first reef ball project in Asia and was instigated for conservation purposes. The National Park has important turtle nesting beaches, and reef balls are used to stop

trawlers from trawling within the resting areas used by turtles during the nesting season that falls between May and October. A permit from the Forest Department is necessary for entry into the park.

Gunung Gading

National Park Trek through the mountains to view beautiful waterfalls and rare plants. You

may come across the Rafflesia, the world's largest flower, whose blooms measure a metre across. Mountains sweep down to the sea. This park lies on the extreme western tip of the State.

The debris-free mountain streams ensure crystal clear waters off some of Sarawak's finest beaches. There are also coral formations attractions for diving enthusiasts. close in to shore that make this yet-to-be-explored dive site ideal for scuba divina. On shore, the park is rich in flora and fauna.

Miri Just 30 minutes off the coastline of Miri, there are several divina spots where natural reefs provide diverse marine life. The dive locations have next to no current most of the time and water temperature averages 30 degrees Celsius. The reefs here are all patch reefs

with varying depths from 7 to 30 meters with average visibility of 10 to 30 meters. You can explore old shipwrecks and spectacular coral reefs. South Luconia Shoals, Eve's Garden, Anemore Garden, Royal Charlotte Atoll Grouper Patch Reef, Sri Gadona and Atago Mari Wrecks are just some of the newest There are more than 15 dive sites with the latest one dubbed "Rig to Reef"- a recently submeraed decommissioned oil platform that is the only one in Malaysia. The est dive season is April to October.

Labuan island is located 115 km south of Kota Kinabalu and 8km off the mainland of Sabah at the northern mouth of Brunei. Its deep harbour and duty free port attract shipping from all over the



X-RAY MAG: 3:2005 **FEATURES**

Sabah



- 12. Labuan
- 13. Pulau Tiga
- 14. Lavana-Lavana
- 15. Tunku Abdul Rahman Marine Park

Pulau Rusukan Besar — are designated

as Marine Parks, the special underwater

attractions of Labuan are its shipwrecks.

Four well-researched and regularly dived

wrecks to the southwest make this area

"the wreck diving center of Malaysia."

Two of the wrecks are from World War II,

the U.S. Navy minehunter, the USS Salure, also known as the "American Wreck,"

Labuan

Labuan

- 16. Mantanani
- 17. Kudat wrecks
- 18. Lankavan
- 19. Mataking
- 20. Kapalai

world and in 1990. Labuan was declared and the Dutch vessel, the SS De Klerk, also the International Offshore Finance Centre known as the "Australian Wreck," which of Malaysia. Although three islands -Pulau Kumaran, Pulau Rusukan Kecil and

> 1980's, the Philippine stern trawler, MV Mabini Padre, locally called the "Blue Water Wreck," and the Tung Hwang, a Japanese freighter locally known as the "Cement Wreck." All four ships lie in 30 m to 35 m of water, with the top portions lying at 8 m to 12 m. The water visibility varies areatly season to season from 6 m to 20 m. The type of diving on these wrecks ranges from novice to experienced wreck divers with penetration possible into the hulls, but the wrecks are great dives

arranged through Borneo Divers.

Pulau Tiga is an island situated in Pulau Tiga Park, located about 35 nautical miles southwest of Kota Kinabalu. Three islands make up Pulau Tiga Park — Pulau Tiga, Pulay Kalampunian Damit (better known as "Snake Island") and Pulau Kalampunian Basar, Pulau

was thought to have been sunk by the Royal Australian Air Force. The other two wrecks were sunk in the

21. Mabul

22. Sipadan

even if you choose not to enter

them. Diving the wrecks can be

Double Horn nudibranch

Tiga is believed to have been formed by the eruption of several mud volcanoes, which, with the combination of subterranean gas pressure and expelled muddy sediment, could have built up the island to its present height of approximately 100 m above sea level. The only resort on the island, Pulau Tiga Resort, offers PADI dive courses and many dive sites for the novice and experienced divers including some unexplored dive locations. A rich variety of marine life can be seen including nudibranchs, bamboo sharks, cuttle-

fish, marbled stingray and, of course, a

visit to nearby "Snake Island" augrantees

sightings of banded sea snakes. The sur-

rounding reefs are shallow with healthy

coral and water visibility ranging from

Tunku Abdul Rahman

6 m to 20 m.

Marine Park is easily accessed from Sabah's capital, Kota Kinabalu, and is part of a larger protected ensemble that offers the double-splendor of land and sea adventures. The marine life that has been spotted here includes manta rays. turtles, lionfish, a multitude of pelagics and lots of coral. During the krill bloom from December to April, whale sharks are sometimes spotted. Located a short 15 minute boat ride from the city of Kota Kinabalu, Pulau Mamutik offers a fine site for macro photography.

Layang-Layang or "Swallow Reefs" is an atoll (14 sq. km) that lies about 300 Glimpses of Malaysia

kilometres north of Labuan near the famous and disputed Spratly group of islands. Its coral walls plunge a staggering 2000 metres down to the floor of the South China Sea. In 1985, the Malaysian Federal Government began reclamation work and created a 50-acre island on one part of the reef. The island now has a

1.067-metre airstrip and a comfortable 90-room three-star resort with a full service PADI dive centre. It is now a world class divina paradise dubbed the "bia fish and wall diving Mecca



Mantanani Islands have a new exciting resort. Dugonas have been seen occasionally in many coastal regions, but they are most consistently sighted around the Mantanani Islands which are a group of three isolated islands northwest of

individuals, regularly visit Layang-Layang.

(3 m) are also found here. Other residents


include the Napoleon wrasse, Hawksbill

turtles, Dog tooth tuna, Giant hammer-

Kota Kinabalu. Until recently, the islands were only known to a few locals. The largest island houses the only dive resort, Mantanani Resort, which is situated at head sharks, numbering about a hundred the western end on the edge of a white sandy bay. Three wrecks have been dis-Manta rays with fin-spans of over ten feet covered and many species of rays can be found: Marbled stingray, Blue spotted ray and large schools of eagle rays. For macro photographers, the "muck diving" head wrasse and the White tip reef sharks. is amazing. You will find seahorses, imperial shrimps, pink-eye gobies, jawfish, blueringed octopus, ribbon eels and many nudibranchs. There are now 16 dive sites identified by Mantanani Resort with many more still to be explored.

Kudat wreck diving is found off the Kota Belud and about 80 km north of northwest coast of Sabah where a group





- A. Great Wall
- B. Gilly Rock
- C. Boxy Avenue
- D. Mantis Avenue
- I. Police Gate E. Sahara Desert J. Italian Place F. Abalone Avenue
- G. Southeast Point K. Hasim Stone
 - L. Three wrecks



X-RAY MAG: 3: 2005

A. Blue Water Wreck

B. Cement Wreck

C. American Wreck

D. Australian Wreck

FEATURES

H. Riza Garden

Glimpses of Malaysia

Sarawak

A. Bimbo Rock

B. Lost Reef

C. Ken's Rock

D. Mosquito Wreck

E. Twin City

F. Jawfish Lair

G. Malu Malu

H. And & Ant I. Supermarket Group

J. Lankayan Wreck

K. Froggie Fort

L. Ricky Rock

M. Coral Garden

N. Fan Garden



LEFT: Deeper reef colonies of red whip and coral seascapes

BELOW: Shrimp living with bubble coral

of islands lie with rarely dived reefs. These islands include Pulau Balambangan, Pulau Banggi, Pulau Jambongan, Pulau Molleanaan, Pulau Balak and Pulau Malawali. A number of wrecks have recently been discovered in this area. All thought to be merchant ships, two are lying at 20 m to 25 m and the third is lying resemble coral gardens. They are completely covered in colorful sponge and soft corals. Marne life around the wrecks being discovered on many of the trips.

includes schools of glassfish, lionfish, scorpionfish and huge resident groupers. The surrounding islands have shallow reefs fringing their shores with all the usual resident reef fish such as the coral trout, butterflyfish, angelfish and the occasional cuttlefish. Sipadan-Mabul Regal Tours, which is based in Kota Kinabalu, now has a little deeper at 50 m. All three wrecks a live-aboard boat, the "Scuba Explorer," regularly visiting the area. As these reefs have rarely been dived, new sites are

Lankayan Island is a virtually uninhabited island and one of the best spots for whale shark sighting. The location of the whale shark is usually indicated by flocks of seabirds screeching high above the placid surface. Lankayan Island is also a true macro-world paradise. Large stretches of beautiful hard and soft corals belonging to numerous genera are preserved, including colourful juvenile fishes. It is possible that some of the species found here are as yet to be identi-





X-RAY MAG: 3: 2005 **FEATURES**



Glimpses of Malaysia

The area around Semporna at Sabah's eastern tip is home to several famous

dive destinations from which a lot of the same dive sites can be reached

Eastern Sabah

Mataking, Kapalai, Mabul and Sipadan. From muck diving to impressive dropoffs, it is all in one place.

Mataking is a small island, about 45 minutes by speedboat from Semporna. There is only one resort on the island, the Reef Dive Resort, with a total of eight executive chalets and two lodges that can accommodate up to 60 guests at one time. The Reef Dive Resort is an ecofriendly dive resort and, from the very beginning, the management of the resort has placed a great emphasis on care for



the environment and the surrounding sea.

Here, tourists can learn and participate in The Reef Ball project during their stay at the resort, 'Reef Balls' are made of concrete, which are then placed at various sites underwater to rebuild corals and to provide artificial homes to the underwater fishes. Since the start of the project, a total of 220 reef balls have been deployed. Coral plantings include Tubastraea Micrantha (Dark Green Tube), Knotted Fan Coral, Sea Fan (Red Gorgonian), pocillopora Verrucosa (Staghorn Coral) and Seriatopora Hystrix (Staghorn Coral).

There are about 30 dive sites around Mataking, its surrounding islands of Pandanan, Timba Timba and the Tun Sakaran Marine Park islands of Bohey Dulana and Gava. The three best-known dive sites that surround Mataking are Magic Rick, Mantis Reef and Alice Wall. The Alice Channel, which is about 100 metres deep, connects Mataking to Sipadan Island, which is only a 45-minute boat ride away.

Midway to Sipadan, we find two other famous dive sites. Mabul and Kapalai Islands are probably the most exciting diving places for macro marine life in the wild. First, on the Ligitan Reefs, a very extensive stretch bordering the deep and vast Celebes Sea, we find a long-kept secret dive destination called Kapalai.

Kapalai Island offers some of the best "muck diving" in this part of the world. Here, divers come face to face with amazing marine creatures. Testing your skills at spotting minute and cleverly camouflaged oddities is well-rewarded. whole section to diving at Sipadan Island. Rare subjects such as cuttlefish, blueringed octopus, sea moths and mating mandarinfish are seen on a regular basis. Although Kapalai is just a few minutes away by boat from Sipadan, one can expect a completely different diving experience. The only resort occupying the island is the Sipadan-Kapalai Resort, which is built on wooden stilts over the reef.

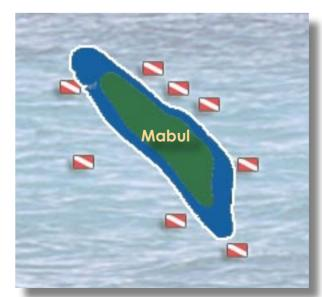
Mabul Island is where the phrase, "muck diving," was coined. Here, many new species have been discovered. A sheltered bay just off the luxurious resort, Sipadan Water Village, provides a natural protection to fish fry. Mabul Island sits just on the edge of the continental

shelf, downsteam from the mangrove delta off Semporna. Due to the pattern of the currents in the area, Mabul Island seems to act as a scoop catching the most amazing sorts of critters. Like Kapalai, the sea bottom at Mabul seems covered with mysterious creatures.

Sipadan Island Just a 15 minute boat ride from Mabul Island is Sipadan Island — a unique island because it sits on the oceanic bottom. With Sipadan and Kapalai practically

across the street from Mabul, the discerning diver has the best of everything within a few minutes ride, not to mention access to the Mabul's magnificient housereef.

In the following pages, we devote a But first, let's go ape and check out the oran-utans at Sepilok.





Profile of the sea floor in the area. One can see that Sipadan Island is a pinnacle located in what is technically the ocean, whereas the continental shelf lies just beyond Mabul Island.


10km

20km





X-RAY MAG: 3: 2005 **FEATURES**



Staff members at Sepilok Orangutan Rehab Center feed and care for the Oranguntans

Men of the Forest at Sepilok

The orangutan, meaning "man of the forest" in Malay, is one of the most endangered of Malaysian wildlife species. Found only in Borneo and Sumatra, the orangutans' survival is constantly threatened by forest fires, felling of trees, poaching and illegal hunting. Orangutans are protected under the Fauna Conservation Ordinance which, among other things, prohibits hunting, trading or keeping them as pets. The population is now estimated to be as low as 15000, and so orangutans are now on the critically endangered list and face extinction within 10 years if nothing is done now.

Orangutans share 96.4% of human genes, and catch most of the diseases that affect man. They are astonishingly gentle, highly intelligent and they gaze at you with almost disconcerting frankness.

The Sepilok Orangutan Rehabilitation Centre

The Sepilok Orangutan
Rehabilitation Centre is situated on
the east coast of Sabah, 23 km from
Sandakan. A twenty-minute drive
from Sandakan brings you to KabiliSepilok Forest, an enormous area of
virgin rainforest. The wealth of indigenous and rare plants, animals and
birds that have found sanctuary
here must be seen to be believed.
The Wildlife Reserve contains the
orangutan rehabilitation centre.

This centre, established in 1964, was set up as a means of housing injured or orphaned orangutans, caring for them and nursing them

Sepilok

Text by Michael Symes Photos by Peter Symes

back to health before they can be released into the forest. Many orangutans that end up here have strayed into logging camps or been rescued from captivity. Many are orphaned babies that cannot survive in the forest alone.

When the rescued orangutans first arrive at the centre, they are often in a sorry state and riddled with diseases. They are put into cages while they are treated for their ailments and nursed back to health. The wardens then teach them how to forage for fruit, climb trees and generally fend for themselves. When they are mid-way through the rehabilitation process they are released into the surrounding forest reserve. The animals then spend most of their time in the forest but often return to one of the centers five feeding platforms for a "free" meal. When the wardens feel that that an orangutan is fully rehabilitated, it is caught and returned to the wild - usually deep in the forest or to one of the National Parks or Wildlife Sanctuaries.

The objectives of the project have expanded in recent years, and while orangutan rehabilitation is still the primary goal at Sepilok, present aims include public education on conservation and research with other endangered species, such as

captive breeding of the rare and endangered rhinoceros.

Possibility for working at Sepilok At Sepilok you could have the opportunity to work with these gentle and highly intelligent red apes in their natural environment. Interaction with these remarkable creatures, man's closest relative,

could be an unforgettable experience. All details regarding the project are to be found at: www.travellersworldwide.com

The Orangutan Appeal Sepilok Orangutan Appeal

Orangutan Appeal UK, founded in 2000, is a registered charity based in England. It is dedicated

to the rehabilitation and preservation of orangutans and their habitat in the Sabah region of Malaysian Borneo. It supports various sponsor schemes, and also publishes material, including a DVD about the Rehabilitation Centre. For further information about the important work of this charity please visit:

www.orangutan-appeal.org.uk

Late postscript For those interested in more information regarding orangutans,

Among Orangutans:
Red apes and the
rise of human culture
has just received a
very positive review
in NewScientist, 22
January 2005 (Vol 185
No 2483). See www.
newscientist.com

Orang Utan

The Orangutan (also spelled 'Orang Utan' or 'Orang-utan' and sometimes incorrectly as 'orangutang') is a great ape with long arms and reddish, sometimes brown hair. It is native to Malaysia and Indonesia.

'Orangutan' is derived from the Malay phrase 'Orang Hutan' meaning "man of the forest."

Orangutan is

derived from the

Malay phrase

Orang Hutan

meaning man

of the forest.

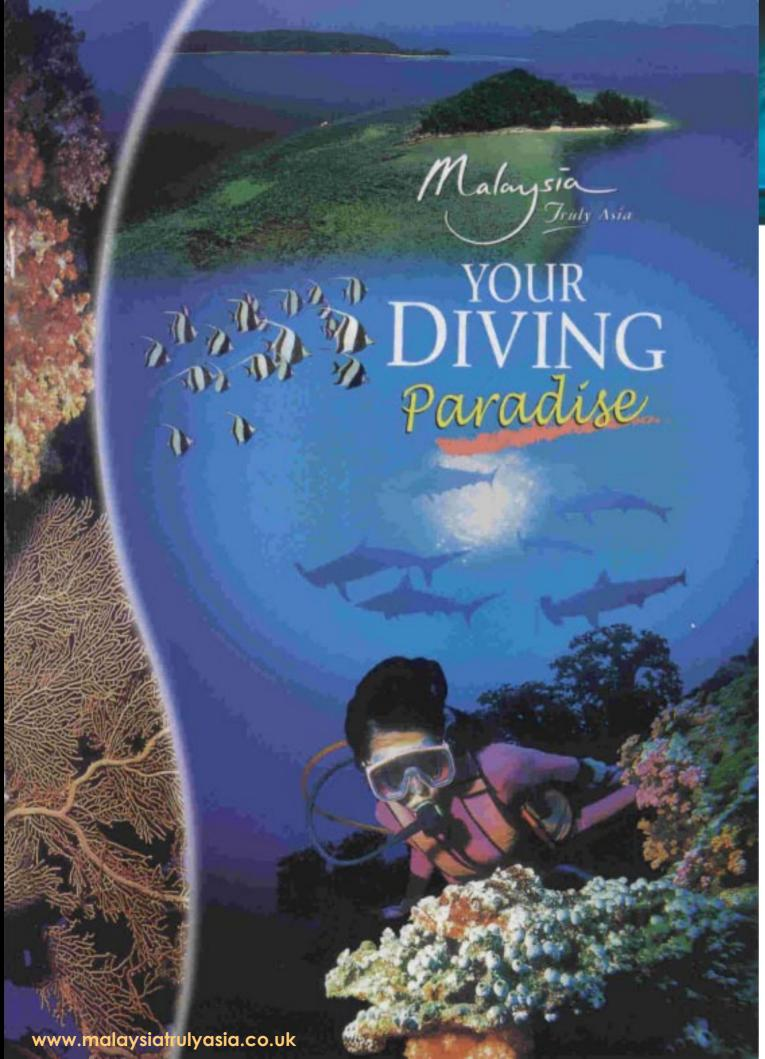
Orangutans are the most arboreal of the great apes,

spending nearly all of their time in the trees. They are only found in rainforests on the islands of Borneo and Sumatra. These two small isolated populations were classified as subspecies until recently, when they were elevated to the specific level (Pongo pygmaeus on Borneo, and P. abelii on Sumatra). Furthermore, primatologists now recognise three subspecies of the Bornean orangutan: P. p. pygmaeus in northwest Borneo, P. p. morio in northeast and east Borneo, and P. p. wurmbii in southwest Borneo.

Orangutans are highly endangered in the wild. Orangutan habitat destruction due to logging, mining and forest fires has been increasing rapidly in the last decade. Much of this activity is illegal, occurring in national parks that are officially off limits to loggers, miners and plantation development. There is also a major problem with the illegal trapping of baby Orangutans for sale in the pet trade; the trappers usually kill the mother to steal the baby.



3 X-RAY MAG: 3: 2005 EDITORIAL FEATURES TRAVEL EQUIPMENT & NEWS ECOLOGY PRO









DERFOR

handler Helle Alslund i Dykkercentret

- * God service
- * Kompetente medarbejdere der ikke oversælger varen
- * Gratis lån af diverse udstyr, hvis den købte vare ikke er på lager
- * Ikke certificeringsfikseret men bare interesseret i god og sikker dykning
- * Flere butikker = større udvalg

Fordele*

3 års Garanti
30 dages Returret
30 dages Ombytningsret
2 års Gratis Serviceaftale
5 års Serviceaftale
Hurtig Autoriseret Service
* Kun i Dykkercentret

w w w . d y k c e n . d k

DYKKERCENTRET

Frederiksberg Niels Ebbesens Vej 24-28, 3323 2662

København Nørregade 38, 3312 0303



Text by Peter Symes Photos by Peter Symes & Gunild Pak Symes

Jacques Cousteau called Sipadan Island a rare pearl. It is thought to have the best diving in the whole world. Take but a few steps from the beach and you can dive straight into vertical drop-offs. The wealth and diversity of species there is quite overwhelming. There are turtles everywhere, with shoals of barracuda and sharks that lay and sleep on the plateaus covered by gardens of coral.

Popular and famous but also exploited beyond what the island's fragile ecosystem could sustain, the Malaysian government was forced to act. Dive operators on Sipadan have had to vacate their structures on the island. Effective January 1st 2005, only day trips are allowed to Sipadan and these are limited to a maximum of 80 visitors.

X-RAY MAG: 3: 2005

Glimpses of Malaysia

Reality check We speed over the mirror-smooth surface at 25 knots — the jungle-covered foothills of Borneo slowly disappear behind us in the white wake. I squint my eyes under the bright tropical sun. Everyone on board this powerful motor-boat is dozing off into their own thoughts.

It all seems a little unreal to me, and difficult to grasp. That little island, like a small green fragile point seemingly hovering on the nearly invisible line of the horizon, in all that overwhelming blue, is the legendary Sipadan. Ever since my young diving days as a sportsdiver, coming here has been one of my biggest dreams. And for me, back when I was a poor student, it was also nearly an impossible dream. But here I am now, sitting and listening to the keel of the boat cutting through the water, as the sun warms me and jetlag melts out of my body.

My thoughts went back to the plane trip out here, to that moment of daybreak when, after a night-long flight from Europe, the plane took its silent descent. I looked down over Asia for the first time. There seemed to be something symbolic in that quiet arrival in Singapore. And now, after having flown over the South China Sea and driven across Borneo, I am here — at last. A great adventure is about to begin.





◆ Orchids

▼ Mokan fishing boat

The myth The boat slows down as we near Sipadan. How small the island is! But there is a large reef surrounding the it. The guide looks down into the water.

We are getting close to Barracuda point, the northerly part of Sipadan's reef. The ocean current splits at this point to flow past the island, so large shoals of barracuda often collect here. Today is no exception. There are both current and barracuda, so we glide carefully into the water and swim quickly down to the edge of the reef at a depth of about 10 meters, in order to get into the lee of the current.

The wall is steep and covered by sponges and corals of every shape and form. I find a small sandy spot where I can sit and collect both my thoughts and all my photographic equipment – flash, cables, bracket and camerahouse. I look up and see an enormous barracuda-carrousel. Above me, majestic predators circle peacefully, while several sea turtles glide by looking like circling aircraft awaiting permission to land on the airstrip reef.

It is a reef abounding with life. Turtles are napping here and there. Or are they keeping a lookout? White-tip reef sharks twist lazily in and out among the blocks of coral, or lay at rest on the plateaus. There are many blue fusiliers sporting deep blue colours and perfect forms, creating their own playful shoal around the barracudas.

I slowly close-in on the barracudas.
I give a gentle kick and make myself streamlined in order to be able to swim

nearer, against the current, without having to make too great an effort. With my eye stuck to the camera viewfinder I move in towards the circling predators.

Suddenly, like a flock of birds in their autumnal migration, the whole shoal changes direction and now comes towards me. A living carpet of fish-faces full of needle-sharp teeth are checking me out. The entire formation passes close by me and then around me.

I hang there in the water, in the middle of a crowd of shiney muscular fish that, at one and the same time, consider me with some interest and yet, like aloof felines, demonstrate an arrogant indifference to my presence. I am just a guest here, and they make sure that I don't forget it.

But soon the barracuda allow me to swim with them as one of their shoal. I look around, and on both sides and over me, their bodies are parallel with mine as we swim slowly forwards. Yet even when they are swimming in a relaxed fashion they move much more rapidly than I can. It is difficult to keep up with them.

The shoal disappears into the blue haze,





X-RAY MAG : 3 : 2005 EDITORIAL FEATURES TRAVEL EQUIPMENT & NEWS ECOLOGY PROFILES PORTFOLIO CLASSIFI

Sipadan

leaving me feeling slightly dizzy after such a multitude of different impressions in so short a time, with an empty camera and a goofy empty expression on my face.

Glimpses of Malaysia

Introspection I shake myself loose of my moment of awe and release a surface marker buov so that the boat can find me. It really wasn't necessary because the boatsman had kept good contact, but I always do it routinely.

We sail quietly in to the little ietty where we have a short break for lunch. We are served scalding hot tea, which we sit and drink while peacefully enjoying the scenery around us.

From the end of the short jetty, one can nearly see straight down the famous drop-off of Sipadan. Just a few meters from the beach it goes down almost vertically. Sipadan is special, in that the



island ascends like a spire from the sea floor, vertically rising straight up from the ocean bed some 800 meters down.

On and around the edge of the reef, many sea turtles can be seen sticking their noses up our of the water to get air. All is tranguil. We go for a walk on the island.

With only 12 hectares, the island is not very big, and it takes just a guarter of an hour to go round it. There are many

huts clumped together in the little bit of jungle that hugs the crown of the island. It seems bizarre. This is a remote outpost of civilization, out where the world seems to be based only on a couple of floorboards. It is a finy island surrounded by an enormous ocean, and there

is nothing here. Nothing, that is to say, other than a fabulous underwater realm for which the diving fanatics of

'The Island in the Borderland' in malay. The name fits very well,

from the continental shelf, and The island is topped by a coral cap. It is an atoll of indeterminate depth that has formed seems to be a magnet for animal





large caverns beneath it, among which is the famous Turtle Tomb. But it also contains fresh water. While the island itself the world are willing to travel half is no bigger than 7-8 football pitches way around the planet to explore! the surrounding reef covers about 200 hectars, and the outer reef has a circum-Strange Pulau Sipadan means ference of 5.7 km. There is a low-water lagoon with sea-grass, different algae, small coral clumps and micro-atolls. The since the island crosses bor- edge of the reef lies at a depth of two to ders in more than one sense, eight meters, where the reef either goes Geologically, it lies six sea miles over into a drop-off (i.e. a vertical coral wall) or a slope. About 2.4 of the 5.7 km is Malaysia's only oceanic island. are vertical or form overhangs, and 2.3 km of the walls have an incline of over 60%.


Politics The island has constantly over a volcano rising sharply been an object of dispute and friction from the ocean bed. This spire regarding the setting of international frontiers. Malaysia, the Philippines and life, and it is that characteristic Indonesia have laid claim the island, which makes the island unique. not to mention, there is still an old Malay The island is porous and has who claims that the island was given to





CLOCKWISE FROM LOWER LEFT: Sipadan Water Village Resort (SWVR) bungalos, Malaysian flora, SWVR Welcome Center & check in, view of SWVR from dive center, indigenous and nomadic Mokan people fish early in the morning and at night

X-RAY MAG: 3: 2005 **FEATURES**



ABOVE: A gentle sea turtle rests on the reef surrounding Sipadan Island, Malaysia INSET: Mokan people live and work and raise their families in wooden fising boats TOP RIGHT: View of the beach at Sipadan-Mabul Resort

is considered "final, without appeal and binding for the parties," the high court found that sovereignty of the islands

belongs to Malaysia.

Notwithstanding, the island was already declared a bird reservation back in 1933, and is therefore protected. There are frigate birds here, as well as sea-eagles, kingfishers, a number of species of dove, and a large number of rare birds whose names I did not catch. In between dives, it really is worthwhile to go round the island to look at the birdlife. The large and rare robber crabs can also be found here, as well as birgo latro, the spectacular coconut crabs which crawl up into the coconut palms to get at the fruit.

At the present time, it is the Malay tourist and environmental authorities who have responsibility for the island. And these authorities are the administrators who determine the ever-changing permits for how many guests are allowed to visit Sipadan at any one time. The authorities have stationed park rangers on the island to look after the birdlife and to protect the sea turtles that come to the beaches of Sipadan to lay their eggs.

Afternoon

After lunch we sail around South Point,

the southern part of the island. The water is still calm. The reef is not so steep on this side, and there are large flat surfaces of coral-gardens with both hard and soft corals. Some 300 species of corals have been identified here.

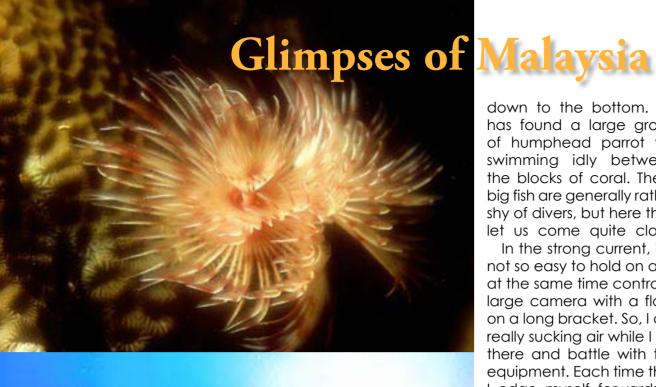
Among the blocks of coral, there are many turtles to be found looking at the surrounding multi-coloured life. Down inside the corals one can find blennies with all sorts of strange growths on their fins. If one looks carefully enough, one can also find ghostpipefish which, with their superb camouflage, can disappear completely into the background. A trained eye is required to spot them when they are not moving.

The current has increased, so we let us drift lazily past the walls of coral in a northerly direction up towards Turtle Patch on the east side of Sipadan. Above us, there is a giant shoal of blue fusiliers and one or two barracuda. Beneath us, further down the coral wall, we can see the sharks patrolling. Most of them are white-tip reef sharks, but other types can occasionally be seen.

At mid-reef, our guide, Alex, waves us



3 X-RAY MAG : 3 : 2005 EDITORIAL FEATURES TRAVEL EQUIPMENT & NEWS ECOLOGY PROFILES PORTFOLIO CLASSIFIE





TOP: A Christmas Tree Worm braves the current BOTTOM: White and red corals at Sipadan Island

Sipadan

down to the bottom. He has found a large group of humphead parrot fish swimming idly between the blocks of coral. These big fish are generally rather shy of divers, but here they let us come quite close.

In the strong current, it is not so easy to hold on and at the same time control a large camera with a flash on a long bracket. So, I am really sucking air while I lay there and battle with the equipment. Each time that I edge myself forwards a couple of meters against the current, it seems as if the manometer needle is counting down like the second hand on a watch. I take a couple of shots a cave-diving certificate. and that's it. I must begin my rise to the surface.

While I hang there at my safety stop and drift under the dive boat, I can see down on to the plateaus on White Tip Avenue. It is an appropriate name. I think that I can count at least 25 white-tip reef sharks resting there.

It has been a good end to yet another day in paradise. I return home to my lodgings on Mabul, where a warm shower and a good meal are waiting. I can hardly wait to aet my film developed.

is a large cavern under Sipadan with skeletons of turtles. It is part of an old legend about the island.

Cousteau's film about

Sipadan was called "The Ghost of the Sea Turtle" with reference to the local superstition. This beautiful film shows a large underwater cavern with the remains of dead turtles. Did they come here to die like elephants in an elephant cemetery? No, the explanation is much more simple and sad.

The turtles swim into the caves and can't find their way out again. So, as they can't get up to the surface to breath, they drown. One is tempted to say, "Just like divers!" After a number of accidents, guides stopped taking divers into the cave. It is now necessary to have

Biology First and foremost, one notices all the sea turtles that seem to be everywhere, otherwise it is the big fish and the beautiful coral gardens on the plateaus and walls so characteristic of Sipadan. But also noteworthy is the fact that 496 species of fish have been recorded at Sipadan — a much greater diversity of species than is seen in the South China Sea. As a visitor, one is also struck by the large shoals of barracuda and jackfish. Manta rays and hammerhead Turtle tomb There sharks are also frequent visitors. It is also worthwhile to look out for the lesser known smaller species and other creepy-crawlies.

Sipadan is situated right



An abundance of marine and coral life thrives under the pier at the dive center of Sipadan Water Village

X-RAY MAG: 3:2005 **FEATURES**

Glimpses of Malaysia

Sipadan



late to recognise

something must be

done to reverse the

impact of human

activities, and it is

by year-end."

Geoffrey Davison





center at Sipadan Water Village, a long wooden walking pier stretches out into the tranquil bay where bungalos rest on stilts, divers prepare to explore Paradise I and II at SWV. delicate red and white soft corals hang from the steep vertical walls supporting Sipadan Island

in the middle of what is called the Indo-Pacific. The region is a great coherent ecological area consisting of the Pacific Ocean and the Indian Ocean, which also

includes southern Japan, the Philippines,

Indonesia and Australia. Of the turtle family, it is mainly the green soup turtle, Chelonia mydas, which populate the waters around Sipadan. This turtle comes to the island to lay its eggs. It can be up to 1.2 m long and weigh over 180 kg. The soup turtle is first and foremost nocturnal, and lives on sea grasses. During the day it rests, and one can often meet sleeping turtles in the corals.

There are also many loggerhead turtles, Eretmochylis imbricata. It can be difficult to distinguish between the two species under the water, but the latter has a shell

with a serrated edge, whereas that of the soup turtle is smooth.

One can normally get very close to the soup turtles. They often appear to be crying. It is thought that that the tears they shed serve to prevent their eyes from drying out and keep them free of sand.

The majority of corals at Sipadan are in fine condition and, like the fish, a large diversity of species is to be found. Within the hermatypical corals alone (these are corals that have symbiotic photosynthesising algae in their cells), over 400 species have been found. Due to the volume

a wise decision to limit dive operators of information, it is not possible to go into any detail here about this to conduct only day topic but briefly it can be stated trips to Sipadan that the low watered plateaus are dominated by elkhorn and table corals, plate and grape corals plus large leather corals. (World Wide Fund for On the walls, fan corals and sponges can be seen. And, at Nature) Malaysia Borneo areater depths, black coral and programme director Dr big barrel sponges dominate.

> **History** Very little is known of Sipadan's early history. A unique and special ecoloay has been recognised at Sipadan since 1933, when the island was designated a bird reservation. It was not before the end of the 1970's, however, that serious scientific evaluations of the reef were ini

tiated, and a deeper understanding was obtained of the significance of the island.

Through the 1980's, the WWF (World Wildlife Fund) was involved in several large investigations, and their results have laid the foundations for the environmental stipulations that now protect the island.

Between the 1930's and 1985, it was mainly fishermen and egg collectors who regularly visited the island. In 1985, Borneo Divers began dive operations on the island. They were the first operators to come to the island. At the start, there was only a tent in which divers could overnight at the island. The first huts came along in 1989. Then, Sabah Wildlife Department built a small experimentaloperator arrived.

An investigation in 1992 showed that about a fifth of the northern reef was affected by the latest developments, with new construction work and the presence of boats and many divers in the water. The reef had previously been damaged by dynamite fishing, but the pratice had ceased with the arrival of humans on the island. Until 1989, all the turtles that could be found were dug up and emptied of their eggs. However, this led to a fall in the population of turtles and the practice was therefore stopped.

In addition to this, it has been necessary to regulate the use of fresh water, to organise the purification of waste water and to establish effective waste disposstation in 1989, and in 1991 another dive al. With six resorts now based on the island, Sipadan was not able to bear





Glimpses of Malaysia Sipadan

the ecological burden in the long run. already have

The diving was still spectacular, but it resorts at both was clear that it could not continue to of these alterbe so. Unfortunately, a nasty kidnap- native locations ping affair in April 2000 had a very chill- that are actualing effect on tourism to the area and ly rated at highforced the government to put a temporary limit to the number of visitors.

mission to build on the island. But there from scuba diving resort oper- fournd on nearis a clear indication that corruption and capitalistic interests have had Sipadan for another year. The Dec. where there are a large role in the development of 31 deadline remained in place for two resorts which Sipadan Island.

Early in 2004, the Malaysian fed-vacate the popular diving spot. and of much beteral cabinet announced the decision to close of all the dive resorts the government will allow only day those found on on Sipadan. Effective on the 31st of December 2004, all five resorts on the island are required to close all their facilities and move elsewhere. Chief Minister Datuk Seri Musa Aman world heritage site by Unesco. Seaventures. On had stated clearly that "we are doing this to preserve the environment, number one diving spot in the world.

er standards.

On Dec. 4. Originally, only one centre had perture the government rejected a request Village Resort, is ators to be allowed to remain on by Mabul Island, the five operators on the island to are both cheaper

> Effective on January 1st, 2005, trips with a maximum limited of 80 Sipadan. There is visitors. The decision is expected to also a convertstrengthen Malaysia's applica- ed oil-rig near tion for the island to be listed as a Mabul called

Geography Between Sipadan and there is a resort thus ensuring Sipadan remains the Semporna lie the islands of Mabul on stilts, but the and Kapalai, which are also interest-As Mabul and Kapilai are close by, ing dive locations. There are accothis fortunately does not mean that modations for divers on both islands.

> These islands are within 15 minutes other, and it is easy es regardles of what you choose to stay.

Island, the target of diving in the area — "the real thing." Considering

ter quality than Kapalai Island, island is so small that you can hardly stand on it.

Mabul is known as the place where 'muck divina' was invented. Muck divsailing time of each ing can best be described as diving for exciting small crawlies on the flat to dive all three plac-seabed. It is an activity that is greatly recommended — one can discover island upon which bizarre new creatures time after time.

Closer to Semporna, you can dive At the moment, among the mangroves. During a long-Sipadan has six er stav in the area, divers should find resorts. They are the time for a special diving excursion to most expensive in the mangroves. It is a different diving area, since they are environment with interesting natural located on Sipadan finds that are unique to the manarove ecosystem.

Evaluation

the Can you take the children or inexlodging prices, the perienced divers to Sipadan? Yes, standard of these and even though it must be acknowledged that the diving is mostly for My favorite location, Sipadan Water feinschmecker and those interested





BOTTOM LEFT: Bungalo chimes are sold by vendors at the resort shops and roadside stalls

> TOP RIGHT: View of the dining hall at Sipadan Water Village Resort

MID RIGHT: Handmade straw baskets, wood flutes and trinkets are sold at open markets

BOTTOM RIGHT: Bags of rice, beans, peanuts, straw hats, fresh pinapples and hanging fruit fill the stalls at open air markets



divers are excluded from visiting the accommodations is disappointing. island. Many of Sipadan's operators







Capital Kuala Lumpur **Area** 330.000 squ. km Malaysia consists of the southern part of the Malay peninsula together with Sarawak and Sabah on northern Borneo. In recent years the country has enjoyed a considerable economic growth, and has declared its intention of achieving the status of an I-land, or first world nation, in 2020.

It has a population of 22 million, of which 53% are Sunni-Muslims. 17% Buddhists, 11% Taoists, 8% Christians 8%, and 7% Hindus. The average life expectancy is 71 years. Ethnic grouping include Malays 59%, Chinese 32% and Indians 9%.

Language the official language is Malay (Bahasa Malaysia). Other languages: Chinese, English and Tamil. English is widespread.

Currency Malay Ringit (RM). Exchange rate: 1 RM=.26 USD or .20 EUR: GNP per capita: US\$ 3.890; Income: agriculture 42%, service 39%, industry 19%

Entry requirements

Passport valid for six months required. Visas are issued on arrival at no cost. Weapons or walkie-talkies are not permitted. Smugaling of narcotics is punishable by death in both Malaysia and Singapore.



Climate Tropical, with a southwest monsoon in May-June and a north-east monsoon in October-February.

Electricity 220 V, 50 Hz. The plugs are of the British type. Ordinary European plugs require adaptors loaned out at hotels.

Health Public hospitals accept tourists in the case of accidents. But talk to your travel agent about travel insurance. European national health insurance certificates are not valid for travel outside Europe. Vaccinations are not required at present, unless one is arriving from an area where yellow fever has been confirmed. According to the local authorities, cholera and malaria have mostly been eradicated in the area. But

it is advisable to contact your own doctor or the State Serum Institute before travelling.

Methods of payment

BIG CITIES: ATMs. VISA, Mastercard, American Express accepted. RURAL AREAS: Cash only. Tips if any, are usually included in hotel and restaurant bills.

Travel agents/tourism

Sabah Tourism & Promotion www.sabahtourism.com Sabah Hotel Association (SHA) www.borneo-online.com.my/hotel

Dive-operators/resorts MABUL

Sipadan-Mabul Resort * www.sipadan-mabul.com.my Sipadan Water Village Resort www.swvresort.com

SIPADAN Borneo Sea Adventures www.bornsea.com Borneo Divers & Sea Sports www.borneodivers.info Adventure Journey World Travel www.borneo.org/ajwt Sipadan Dive Centre Sdn Bhd www.mattasabah.com/sipadandive

KAPALAI & SIPADAN Pulau Sipadan Resort & Tours www.mattasabah.com

SARAWAK Sarawak Tourism Board www.sarawaktourism.com

SABAH Sepilok Nature Resort sepilok.com

* Resort has nitrox and trimix See directory page for more info



Neon bright dive gear and BCDs dry very quickly under the tropical sun as they lay strewn on the pier at the dive center at Sipadan Water Village Resort

is, if you don't jump down into a strong current, or dive too deep, or go into caves for which you have no training.

On the other hand, the experienced diver can find numerous challenges here. Nitrox and technical diving are available on the neighbouring island of after rain because sediment is swept Mabul, where many photographers will also be pleased to find E-6 developing.

It is rather a question of whether or not you want to spend your money on a travelling companion who perhaps might not be able to really understand and appreciate Sipadan. When all is said and done, it costs a great deal more to go to Sipadan Island, than say, staying a week at the Red Sea, due to the cost of air travel to a desination half way around the world.

But everyone, whatever their level of competence, will bring home the experience of a lifetime. Especially so if you round off the trip with an excursion into the jungle to see the proboscis mon-

in nature, it is not difficult in itself — that keys, go trekking on Mount Kinabalu, white-water rafting in Saba, or visit the orangutan reservation at Sepilok.

Visibility and Current

Visibility at most of the diving locations near to the coast decreases greatly out into the sea. But at Sipadan, which rises directly from the ocean bed, visibility is generally quite unaffected by rainfall, and a visibility of under 30 m is a rarity. One can dive at Sipadan the whole year, but the visibility can change greatly from one day to the

There can be strong currents around Sipadan, or there can be none. Especially around Barracuda Point and South Point, there can be guite a 'storm' under the water, which requires good physical condition of divers. But good visibility and good captains on the dive boats make it easy to go on an entertaining current-dive.

X-RAY MAG: 3: 2005 **FEATURES**

Ecology

Edited by Michael Arvedlund

INThe tale about SINOSC & Clownfish Chemistry



There are 28 recognised anemonefish species and ten species of host sea anemones. All anemonefish species are obligate symbionts of one or more host anemones in tropical and subtropical coastal waters.

Even before the clownfish achieved Hollywood stardom as cartoon character Nemo, most of us, divers and nondivers alike, knew about this little colorful fish nesting in a stinging sea anemone. As popular photographic subjects the symbiotic relationship between the fish and their invertebrate hosts have become one of the most well known images from the world beneath the surface. What is less known, however, is how the fish avoid being stung.

Text by Michael Arvedlund & Peter Symes Photos by Peter Symes, Michael Aw, Edwin Marcow & Malaysia Tourism



odd relationship that not only works, but also is necessary at least on the part of the clownfish, which in nature is never found without an anemone whose stinging tentacle offers them protection from becoming prey of larger

tects the anemone against being preyed upon by the butterflyfish. As most divers, who have the experience of taking a closer look at clownfish in an anemone, will testify, these fish are quite territorial and will protect their anem-

one very aggresively. They will fearlessly nibble at divers hands and poke at lenses.

Not plants Sea anemones, which contrary to their name are not plants but animals related to corals, live throughout the world's

oceans. However, out of nearly 1000 species of sea anemones, only 10 are host to anemone fishes. These are found in the parts of the Indian and Pacific Oceans that lie within the tropics, or where warm tropical waters are carried by currents. Consequently, we find the associated clownfish in the same places. The anemones that are host to clownfishes must live in sunny places. They exist only in shallow water, because within the cells of an anemone's tenta-stickiness. Within each capcles and oral disc live microscopic algae, which, like all plants, require sunlight for photosynthesis. In this process, sugars are produced from carbon dioxide and water. Some of these sugars fuel the algae's own metabolism, but most of them "leak" to the anemone, providing energy to it. This is, by the way, another example of symbiosis.

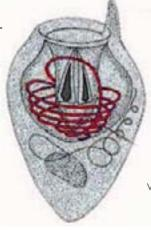
There are 28 species of clownfish and they all exhibit unique patterns of association with host sea anemones in nature. It ranges from the extreme specialist, the spine-cheek anemonefish (Premnas biaculeatus), which lives with one

host species only, to the generalist Clark's anemonefish. (Amphiprion clarkii), which occurs with all ten hosts.

Nematocysts Sea anemones are related to corals, iellyfish and hydra. Together they make up the phylum cnidaria. A common trait for the cnidaria are nematocysts, the harpoon-like stinging capsules that give iellyfish their sting, fire coral their burn, and the tentacles of some sea anemones their sule is coiled a fine threadlike tubule many times the capsule's length. When the capsule is stimulated to fire, the tube shoots out — invertina like the sleeve of a coat turned inside out — to penetrate or wrap around the target. Nematocysts function in prey capture and many can inject toxins, which are delivered to predator and prey by or through the evertina tubule. The threads are frequently armed with spines that aid in puncturing a hole in the prey.

Over the years, many biologists have wondered how it is possible for the clownfish to adapt to such a hostile embrace. It has been sug-

gested that the tentacles of the particular anemones do not contain nematocysts but all 10 host species are quite typical in this regard. It has been mentioned that the fish may not actually touch the tentacles. But while this is true for some Caribbean fish that seek protection behind and under sea anemones. as most divers will know clownfish do swim among tentacles, and in fact sleep on the oral disc at night. Another suggestion was that the skin of anemone fishes is thicker than normal so nematocysts cannot penetrate it, but this is not the case, the skin of clownfish differs little in thickness from that of other fishes, and may even be slightly thinner than that of the damselfish. Also, as mentioned below an unprotected anemonefish can indeed be killed by its



Nematocyst. Upon discharge, the coiled thread bores it way into the tissue of the prey, injecting a toxin with a paralyzing action



X-RAY MAG: 3: 2005 **ECOLOGY**

Nemo's Nose & More Clownfish Chemistry

host's sting. Finally it has been suggested that while a fish is present, the anemone will not fire its nematocysts. But although a sea anemone seems to be able to have some control over its firing, it still stings and captures prey while harbourina clownfish.

The biochemical details remain ambiguous. What we do know is that some anemone fish species have evolved resistance to toxins secreted by host anemones, but the essential protection from the nematocysts stems from the anemone fish skin mucus. Anemone fishes are innately protected from some anemone species but must acclimatise to live with others. Most anemone fishes are stung by unnatural hosts, i.e. hosts they do not live with in nature. However, the protection mechanism remains

largely unclear. Several hypotheses exist, though they are not mutually exclusive.

Protection What seems to be the matter, is that clownfish somehow acquire or elicit protection, and that this protection can also disappear again. In experiments in aquaria where the clownfish has been separated from its host anemone for more than a few days or weeks. when the partners are then reunited and the fish swims into the host's tentacles, it withdraws rapidly, appearing to have been stuna.

Depending on the species involved, this reaction is sometimes very obvious. However, a stung anemone fish will return to its host and carefully and aradually expose itself to the anemones tentacles through elaborate stereotyped

motions, first touching the anemone with its ventral fins only, then exposing its entire belly. This process may take a few minutes or several hours but in the end the clownfish is able to dive right in.

Who? So, is it the fish or the anemone that is responsible for the protection? A clownfish which has been living alone will be stung by an anemone already harbouring another clownfish. It seems that the protective agent resides in the mucus coating that anemone

fishes, like all fishes, have on their surface. But what is the source of this protective mucus? It has been speculated that when contact between the clownfish and anemone is initially made, the fish smears mucus from the anemone all over itself. And just as the sea anemone does not sting itself, the fish is thereby chemically camouflaged: it is, essentially, a fish in anemone's clothing. The fish's normal behaviour of returning to its anemone at least once a minute can be interpreted as serving to maintain its protective layer of mucus. According to this theory, what allows clownfishes to live in this peculiar habitat is their unusual behaviour.

However, not all biologists subscribe to this hypothetis. There are other sci-

entists who believe that the presence of protective mucus is the result of the fish being protected and not cause. According to their beliefs the fish's own mucus has evolved to lack components that stimulate nematocyst discharge. and the observed "acclimatization" behaviour just an artifact of artificially separating animals that normally never are parted. The secret to clownfishes' peculiar habitat, according to this interpretation, is their unusual biochemistry.

However, experiments have provided evidence that both fish and anemone may be active in forming the symbiosis for at least one combination of fish and anemone species. A fish kept in an aquarium with a surrogate sea anemone made of rubber bands glued to a Petri dish required an average of

only 20 minutes to acclimate to a real anemone, whereas the acclimatization time being directly exposed to a real host anemone was two and a half hours. It appears that the mere perception of what seems to be a host anemone elicit the fish to produce an especially protective mucus, but since it must still undergo a period of acclimatization, that alone does not suffice. It seems necessary that the anemone alters or adds to the mucus somehow. ■

RECOMMENDED READING:

DAPHNE G. FAUTIN AND GERALD R. ALLEN. 1997. FIELD GUIDE TO ANEMONEFISHES AND THEIR HOST SEA ANEMONES. REVISED EDITION. WESTERN AUSTRALIAN MUSEUM, PERTH, PP 160. ELECTRONIC VERSION: HTTP://BIODIVERSITY.

UNO.EDU/EBOOKS/INTRO.HTML







X-RAY MAG: 3: 2005 **ECOLOGY**

ecology

Chemical imprinting may be more widespread among reef fishes than was previously thought




PHOTO BY MICHAEL AW

Nemo's Nose & More Clownfish Chemistry

Text by Michael Arvedlund

Clownfish find their hosts by remembering their smell, which drifts over them as embryos.

Sea anemones have long been known to release very powerful olfactory compounds, which might best be described as perfumes. It seems that Clownfish become 'addicted' to the perfume as an embryo in the egg, lying next to the sea anemone covered in perfume-like compounds it releases. This hypothesis had to be proved underwater by locating a lot of clownfish egg-clutches nestled by host anemones. Over several weeks of successful dive-investigations, we observed about 40 pairs of clownfish with egg-clutches and, without exception, they had all placed their clutch right next to their host gnemone's column, not even a millimetre away.

By good memory, and a keen sense of smell, juvenile clownfish can quickly track down a suitable sea anemone by smelling their way to the perfume, when they settle on the reef two weeks later. Earlier American and Japanese research on the fate of reef fish larvae established that clownfish larvae emerge from the egg case after seven to nine days, and immediately swim to the surface. They swim around in the ocean, sometimes drifting with the currents, vulnerable to the environment, and feeding on plankton.

After two weeks, the juvenile clownfishes are about a centimetre long and ready to settle on the reef. This always happens in the middle of the night, when there is less chance of being discovered by a hungry predator. Once the fish reach a coral reef, the search is on for a suitable host sea anemone to take them under its protective tentacles. Not all of them will be fortunate enough to find one, and the unlucky ones will end up on the menu of many larger fish or invertebrates on the reef. But for the lucky surviving ones, the smell they instinctively remember is their passport to safety.

This chemical imprinting may be more widespread among reef fishes than is thought, and smell the trigger which leads most fish to coral reefs when they come to settle. It is thought that olfactory cues, perhaps released from corals, similar to the perfume released from sea anemones, might be the trigger for many juvenile coral reef fish to settle.











RED SEA

DIVE TOURS

EXOTIC ISLES

FCYPT



ATLANTIS TRAVEL'S WORLD OF EXPERIENCES

RED SEA BOAT TOURS, ADVENTURE TRAVEL & FAMILY VACATIONS—ENJOY SHARM EL SHEIKH'S BEACHES, CRYSTAL-CLEAR WATER, SUN AND SIGHTSEEING YEAR ROUND.

DIVE TRAVEL WE ARRANGE DIVE TRIPS, DIVE COURSES AND DIVE CRUISES TO LOCATIONS THE WORLD OVER.

EXOTIC ISLES HONEYMOONS OR JUST A ROMANTIC CRUISE TO THE MALDIVES, MAURITIUS, THE SEYCHELLES, BALL OR LOMBOK.

EGYPTIAN CULTURE TOURS CULTURAL TRAVEL, NILE CRUISES AND ROUND TRIP TRAVEL, EGYPT OFFERS FANTASTIC SIGHTSEEING.

ATLANTIS REJSER A/S
FREDERIKSBERG ALLE 44
DK-1820 FREDERIKSBERG C
TLF.: +45 70 22 48 40
E-MAIL: MAIL@ATLANTISREJSER.DK

WWW.ATLANTISREJSER.DK



X-RAY MAG: 3: 2005 EDITORIAL FEATURES TRAVEL EQUIPMENT & NEWS ECOLOGY PROFILES PORTFOLIO CLASSIFIE

Edited by Andrey Bizuykin & Peter Symes

THE FACTS AND VIEWPOINTS IN THIS SECTION ARE NOT NECESSARILY THE VIEWS OF X-RAY MAG. EQUIPMENT PRESENTED IN THIS SECTION HAS NOT BEEN TESTED BY X-RAY MAG STAFF, NOR ARE THE ITEMS WARRANTED, INFORMA-TION PROVIDED IS CONDENSED FROM MANUFACTURERS DESCRIPTIONS. TEXTS ARE USUALLY EDITED FOR LENGTH, CLAR-ITY AND STYLE LINKS ACTIVE AT THE TIME OF PUBLICATIONS

New & Interesting Equipmen



Ellipse Alaska Cressi presents a new version of the Ellipse Titanium, for divers who mainly use regulators in cold water. The MC7 diaphraam first stage comes with the Cressi antifreeze kit that completely seals off the external elements of the first stage from contact with water. The second stage is identical to the one used in the Ellipse Titanium. www.cressisub.com

Third Generation Even before this new 'III', Sea & Seas Motormarine series was already a true classic, and the new generation of Motor Marine looks more than capable of living up to the reputation of its forebears. The III is more rugged and offers more controls than ever before. With features like two point focus for fast reliable focusing and a target light for accurate framing, the

ning photographer. Advanced features like strobe bracketing control and pushbutton shutter speed control provide creative freedom for the experienced III are on the top or back of the camera making them easier to read and operate. Price in the U.K. £844 / \$1486 USD / €1219 EUR. www.seaandsea.com

iPod u/w H20 Audio is launching the first underwater cas-

ing for the Apple iPod. The H20

for \$150 USD. The casallows for underwater dial and push button access to a maximum of 10 feet (3 Meters) and full protection in wind and rain conditions. www.h2oaudio.com

h20 audio

Backbight

www.seadesigns.com

\$110 USD

photographer. All the controls of the MM SV-iMini will ship

Quotes & Comments

Professor Negropante on 'Featuritis' in software

"The speed and performance of software worsens with each succeeding release because of featuritis, the tendency to bloat new releases with features and options that monopolize the hardware's improved speed and memory. What you actually get is 10 different ways to do the same thing, with fewer and fewer of them intuitively obvious. Bloatware keeps the costs of computers, phones and other devices basically the same, thanks to featuritis. Users should reject the attitude that they are stupid, and that machines must be built the way they are."

"Simplicity should be a rule of thumb for mainstream products, while dedicated, special-purpose devices could be created for consumers of advanced features by adapting software to make the hardware act in different ways. The long-term strategy is to imbue computers with common sense."

"Simpler machines can be much less expensive, and while consumers, I believe, want this badly, the manufacturers have little interest in making this happen because the high end of any market is more profitable."

Nicholas Negroponte is the Wiesner Professor of Media Technology at the Massachusetts Institute of Technology and founding chairman of MIT's Media Laboratory. In 1995, he published The New York Times bestseller, Being Digital, which has been translated into over 40 languages. In the private sector, Professor Negroponte serves on the board of directors for Motorola, Inc.

On the grapevine Due to be realeased on March 1 is Mares new concept of "Limited Edition". According to a recent pressrelease dive equipment can now be custommade to order. The Italian manufacturer is responding to a slowing market by putting out equipment such as regulators and bcds in limited numbers of max 2,000 numbered pieces each. Number 0001 in each series can't be ordered but it will be offered the highest bidder in an auction and the proceeds will go to a charity



Sea & Sea On-line **Photography Course**

to underwater photography training: taught by underwater imaging expert, Marty Snyderman.

The comprehensive program is designed exclusively for owners of the Sea & Sea MX-10 System. The entire MX-10 system is covered along with Sea & Sea introduces a novel approach popular Sea & Sea accessories including the Close-Up Lens, Macro Lens, 20mm Wide Lens The MX-10 On-line Photography Course and the Fiber-Optic System. The course is easily accessible through a password protected area. Students have one year after their initial session to www.seaandsea.com

return to the site as often as they want, whenever they want, wherever they might be on the globe. As long as photographers have web access, they can review needed skills or techniques from an exotic resort, live-aboard or from the comfort of their home.

The price is \$29.95 USD



Slate Slip A 2 or 3 pocketed, arm mounted slate holder. The diver can carry, and easily view more than one table or run time. Elasticated straps and Velcro fastening on pockets. Inside pocket size 10cms x 14cms SRP: £18.00

www.bowstonediving.com



ArmorProducts In or out, it's up

This dry boat backpack keeps your

to you where you want to keep water.

gear dry even in a wet boat environ-

ment, and keeps your car and cloths

dry from wet gear you pack away in

the backpack after a dive. The pack

features touch PVC rubber coated

tapaulin material, 100% non-corrossive

PK zippers, contoured backpack straps

with BCD style D rings, detachable with

dry hidden pocket, regulator pock-

et, padded with access from inside

for extra protection, continuous

inches of storage space.

www.armorbags.com

loop webbing for maximum dura-

wide x 12" deep, and 6,000 cubic

bility, roomy size: 26" long x 18"



New style for the casing of this instrument, with coloured inserts

to improve its look. The strap is also new, with stretch inserts to absorb the squeeze of the suit deep down.

www.cressi-sub.it



A completely new interface both in terms of software and hardware. The hardware uses a new clamp that is easy and quick to position onto the computer contacts, to download the data to the PC (USB port). With the

software you can create a comprehensive electronic logbook, with lots of information inserted automatically and other data that the user can insert manually. There is also a sophisticated simulator for dives using air or hyper-oxygenated mixes, which makes it an extraordinarily effective educational tool.

> **Shark** These diving car emblems display underwater with way more class than any "Divers do it deeper" bumper sticker. Stick it to your car, boat or computer - the Dolphin Diver emblem will make a big splash with all your dive buddies all over the world. Fabricated out of a high quality polymer Signs

of SuccessTM emblems are made to withstand car washes, road salts, and sunlight for years of indoor or outdoor display without fading or discoloration. The plaques are approximately 6" long and 2 1/4" tall and come with a strip of foam adhesive tape. From \$8.95 www.signsofsharks.com

F2 Pouch Set - Battery Pack and Lamp Holder

This packet contains a pouch to carry the battery pack, 1 strap to ao around the bottle and an elasticised holder on a quick pull Velcro tab. SRP: £15.00. www.bowstonediving.com




Primetime Scubapro-Uwatec writes: tThe Aladin PRIME is the NEW Uwatec computer for recreational divers with an array of features that compete with other manufacturers' top end products. This new computer is easy enough to use for anyone who is new to diving but at the same time has the necessary, advanced features to satisfy the more advanced diver. www.scubapro.co.uk



Do you surface from your dive with aching jaws and teeth? Well, Manta-Bite could be the answer to your pain. Unlike other "orthodontic"



mouth pieces, this unique design uses your cheeks, not your teeth, to keep the mouthpiece in place. This greatly reduces pain from jaw gripping as well as wear and tear on the mouthpiece itself. This will especially help divers with TMJ problems, removable dental appliances, missing back teeth or dentures. It's the most comfortable mouthpiece on the market, www.manta-bite.com









New Analyst 4.01 Analyst 4.01 is available

in a Standard edition for the recreational diver and a Professional edition with added fea-

tures for the more advanced diver. Analyst 4.01 is capable of checking for edition updates and automated registration/activation when the P.C. is connected to the internet.

It also supports both USB and serial port interface protocols. Dan Export files for Diver Exploration are Level 3. Analyst 4.01 supports the Cochran Commander, Commander

EMC-16, Commander EMC-20H and the Cochran Gemini, but not the Nemesis series or the Commander Plus, Commander Nitrox and the Gemini Plus. Additional features that are,

or soon will be available in the Professional edition are:

- Blending Wizard
- Planning/Simulator (200 m)
- Inter-Dive Event Profiling
- Confined Water Protocol
- Script Files
- Half-Time Compartments Graph
- Parametric Cloning
- Flight Data Recorder

Download the Demo Edition of Analyst 4.01

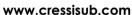


Halcyon Apollo HMI Video Lighting. Introducing the world's first portable underwater studio lighting system, the Apollo HMI. The same quality and intensity of lighting that you would expect to find in a studio HMI lighting system, only capable of extreme depths independent of any surface-supplied power source.

By incoporating Halcyon's Helios NiMH battery technology into the Apollo HMI's design, Halcyon has been able to shrink the canister size down to less than a "standard" 14 amp hour lead acid primary light canister. The new NiMH Apollo HMI is one-third the size of the original Apollo HMI, with a longer burn time.

www.halcyon.net

Perla From Cressi, a new mask that copies the lines of the Focus. It has separate lenses, a skirt edge that adapts well to most faces and a much smaller inner volume. It is made from soft, transparent or dark silicone, and comes with strong and quick action buckles to adjust the strap. It is particularly suitable for free diving or snorkelling, but is just as appropriate for scuba diving.





Tech Pouch with

Scissors Good sized pouch with a D ring sewn inside, a zipped opening and a velcro front pocket for extra storage. Will slide onto 50mm webbing. Size 24cm x 24cm x

9cm. Complete with a pair of stainless steel scissors in a pouch, sewn to the font. SRP: £50.00 at

www.bowstonediving.com



Greenforce The info at the manufacturers website is rather compact: 6 Volt (NiMh 5 x 4,5 Ah). STD6 (Xenophot 20 Watt) Burn time: 75', incl. handle and slow charger. Total length 180mm. Weight in air 1100 gr. Weight in water 630 gr. www.green-force.com





Seas new Video Light is compact, lightweight and made of synthetic resin body.

The LX-15, installed with a 15-watt 4.8 V halogen lamp has a continuous burn time of 40 minutes (when using Ni-MH 2,400 mAh battery), Ni-MH batteries sold on the market can be used, so there is no need to carry around exclusively-designed battery a charger. Equipped with a newly-designed reflector, with a beam angle of 70° even light from the center to the edges without a hotspot can be maintained, making the LX-15 very suitable as a video light.

www.seaandsea.com

'K-19 submarine' Vostok Amphibia automatic retro look Waterproof 200 m screwed head.

Round shape solid case, size is 39 x 12 mm. All stainless steel case. Rotating

bezel with markinas. Band width 18 mm Stainless steel bracelet. Price ea. 54.00 USD

www.russiantime.com



Pressrelease:

Suunto and Aida announce cooperation



Suunto D9 ment

Suunto, the diving instrubecomes the ment market leader official AIDA worldwide, and AIDA, the **depth instru-** International Association for the official depth instrument. As Development of Free Diving, have engaged in a co-opera- the first time ever, the exact

Rebreather Wings Custom

Divers has launched the Variable

Buoyancy System. This dedicat-

ed rebreather wing has extra

width allowing for the wing to

inflate properly. The VBS has

The compartments (which

are completely independ-

offering the diver variable

buoyancy capability, whilst

panels allow for controlled

the elasticated cordless side

even deflation. The design of

the neck section ensures that

the breathing loop and hoses

are not caught and snagged,

no matter what position the wing

is bolted onto the back box. Divers also

benefit from 4 D Rings attached to the

easier task. www.customdivers.com

Wing, making mounting accessories an

three zippable compartments

around the outside of the wing.

ent of one another) expand,

tion related to AIDA diving events for which the Suunto D9 has been chosen as the result of the co-operation, for

profiles of the record dives can be monitored afterwards. AIDA will publish all suc-Due to a sampling rate as low cessful world record dive as 1 second, and 200 meter depth display, the Suunto D9 can produce detailed informa-

tion on the record attempts. profiles using the Suunto Dive Manager PC-software.





Ikelite JVC DZ7 housing. A

delightful compact size housing and camera allows you to capture the moment with the latest digital video technology, including digital stills that can be printed or sent as electronic mail. Molded of clear polycarbonate to provide seamless construction and corrosion proof performance. This "Clearly Superior" design provides full view of the camcorder, control functions, and assurance the system is safe. Changing between video and stills underwater requires only the flip of a switch. Link: Sample digital still photo. The housing operates safely to 200 feet. The housing lens port is threaded for 67mm wide angle lenses of Inon and Epoque.

www.ikelite.com

Pelican case The new 1610 case will be the toughest and biggest airline-legal carry-on case on the market. Complete with side handle, front handle and convenient extension handle, it will be the perfect rolling travel companion. An added value to this case is the effortless release latch for the extension handle. Also, the padlock protectors provide added strength and extra security against cutting and theft.





SUUNTO SAFFTY NOTICE ABOUT ■ THE NEW D9 COMPUTER.

Suunto production tests have found a software fault in the first series of Suunto D9 computers (products with serial numbers 4xxxxxxxx - 450000699, software version 1.x.x - 1.2.4). Suunto advice is that the above numbered D9 computers are not dived with before a software update has been made.

Although highly unlikely, the fault may under certain circumstances cause the depth and time display to update slower than normal. Any potential problems are avoided by upgrading the D9 software to version 1.2.8. There have been no reports of users experiencing



www.pelican.com

Sea Eagle II - Dual Bladder Wing from Northern Diver. Each of the independent bladders comes with its own power inflator and fitted with a shoulder pull-cord dump and an auxiliary rear kidney dump. The stainless steel backplate with comfort pad makes the Sea Eagle ideal for single or twin cylinder rigs. 2 front utility pockets, mounted on the waist straps, have velcro flaps, top and bottom, and can be used as easy-ditch secondary weight pouches or as conventional

pockets. The Sea Eagle II incorporates a chest strap and crotch strap in conjunction with the internal cummerbund, making it one of the most comfortable and functional jackets on the market. Sizes: M, L, XL. Stainless Steel Twinning Bands and Manifold Available.

www.northerndiver.com

Free Scuba Buoyancy Simulator Software


This FREE program simulates some of the effects of diving with SCUBA. Some of the effects are exaggerated

for instructional purposes. Click on the download links below to download either a Macintosh or Windows version of the program:

- Macintosh
- Windows







media



Books, Film, DVDs, CDs

Edited by Peter Symes & Michael Symes

The Submarine Disaster

That Rivered the World and

Put the New Russia to

the Ultimate Test

POINT & CLICK ON BOLD LINKS



A Story of Exploration

Compass: A story of exploration and innovation, by Alan Gurney Hardcover: 288 pages, W. W. Norton & Company; ISBN: 0393050734. \$22.95 Centuries ago, a sailor's directional aids and vision. compass was developed in the 12th century, maps and charts could not be used with accuracy. but early discoveries that

lodestone could

netize a needle were followed by a large number of devices. In 1901, the magnetic compass was finally replaced by the gyrocompass. Yet despite 20th-century technological upgrades, the magnetic compass still remains a fail-safe measure. This book relates the intensely interesting search to perfect that essential navigational device, the compass, its history up to modern times being filled


> befell sailors who misused it. www.amazon.com

with the stories of disasters that

Sea Turtles

Sea Turtles: A complete Guide to their Biology, Behavior, and Conservation, by James R Spotila, Hardcover: 224 pages, The Johns Hopkins University Press: ISBN: 0801880076, \$24.95

For more than a hundred million years, sea turtles have been swimming in the world's oceans. Having escaped the mass extinction that wiped out the dinosaurs, these ancient reptiles today face new dangers that threaten their survival. Marine biologist Spotila has spent much of his life unraveling the mysteries of these creatures and working to ensure their survival. In Sea Turtles, he offers a comprehensive and compelling account of their history and life cycle based on the most recent scientific data - and suggests what we can do now to save them. Sea Turtles is illustrated with stunning color photographs by the world's leading nature photographers. www.amazon.com



Coming titles Calfornia DVD

Calfornia marine life identification Hammerhead Press

Hosted by Kristine Barsky, a professional marine biologist, with over 30 years of diving experience. Learn how to identify many of the most common marine creatures seen underwater off the California coast. More than 80 species of marine plants and animals are included in this program.

www.hammerheadpress.com



Totally Wrecked DVD

Plavina time: 60 minutes, Produced by Full Circle Productions, £14.99

The DVD follows the Full Circle Wrecks team as they dive the World's top ten shipwrecks. Included are all the best dives on each wreck, information on the operators and, of course, the slightly wilder side of a Full Circle Expedition. Follow the team as they have a close encounter with killer whales in New Zealand, explore an ancient Maori cave system, find human remains in Truk, experience real drama in the engine room of a wreck in Grenada, and dive the clearest water on earth outside the polar ice caps.

www.fullcircleexpeditions.com



Disaster at sea

Cry from the Deep: The Sinking of the submarine Kursk, Ramsey Flynn, Hardcover: 282 pages, HarperCollins; ISBN: 0066211719. \$25.95


A superb account of the loss of the Russian submarine Kursk in the Barents Sea in August 2000. Torpedoes containing hydrogen peroxide exploded in the Kursk, causing a blast registering 4.2 on the Richter scale, sinking the submarine. A few of the crew survived the explosions, but they probably did not live more than a few hours longer. Flynn reconstructs what he can of the fate of the submarine. The Russian Northern Fleet failed to recognize the obvious signs of an accident, and failed to take any constructive action. They also failed to inform political superiors, and didn't allow any cooperation RAMSEY FLYNN with the efficient rescue gear of the NATO navies. Russian officials were then caught in several outright lies. Several critical hours were lost

> as fleet commanders failed to report that something dreadful appeared to have happened to one of its boats. This sealed the fate of those still alive in the submarine. www.amazon.com

Where to go

Dive - The Ultimate Guide to 60 of the Word's Top Dive Locations Monty Halls, Paperback: 320 pages, Ultimate Sports Publications Ltd: ISBN: 0954519914. £20.00

Authoritative, in-depth reporting on 60 of the world's top dive locations, including detailed accounts of the best dives and marine life at each location. This guide is packed full of practical dive information and welldesigned data tables that enable the reader to identify key facts easily and quickly. It is totally up-to-date



www.amazon.co.uk

and well presented in a large page format that allows space for over 300 stunning colour photographs and high quality mapping of each location. It tells you everything you need to know about water temperature, visibility, local dive centres, dive governing bodies, conservation and important safety information, with useful telephone numbers and websites as well as general information about the geography of each location, local culture, visa requirements and how to get there.



disney.go.com

Aliens of the deep in 3D

A 45 minute 3D film, directed by James Cameron. Academy Award winning director James Cameron takes audiences to the bottom of the ocean to encounter some of the strangest life forms on Earth, while inviting us to imagine what future explorers may someday find on other planets. Aliens of the Deep presents the highlights of more than 40 dives made to the Mid-Ocean Ridge, a submerged chain of mountains that winds 46,000 miles around the globe.



Sharks 3D

A new 3D IMAX movie, Jean-Michel Cousteau, the United Nations Environment Programme and 3D Entertainment joined forces with this new 3D film that offers an astonishing, up-close three-dimensional encounter with nature's ultimate, yet endangered predator while delivering a compelling conservation message. The film brings the viewer face to face with a multitude of the world's great shark species, including the Great White, Whale Shark and Hammerhead. Audiences experience them as they truly are in their natural habitat: not wicked man-eating creatures, but wild, fascinating, and highly endangered animals. The film, shot on location in Guadalupe Island, Socorro Island and the Sea of Cortez, Malpelo Island, the Red Sea, Sodwana Bay, Mozambique Channel and Rangiroa Atoll, consists uniquely of underwater footage. sharks3d.com

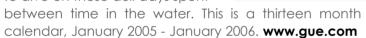
Books, Film, DVDs, CDs

CORAL REEF

Looking for a calendar?

GUE's 2005 Calendar Global Underwater 2005 Explorer's Calendar is now on sale. \$17.99 + shipping. This is the perfect gift

for anyone who loves diving. The calendar, 8½ x 11 in, features amazing photos from David Evans, Andrew Georgitsis, Claudio Provenzani, David Rhea, Anthony Rue, Sonya Tittle, and Gary Woods. The calendar will remind you of why we live to dive on those dull days spent






The Magnetic Island Underwater 2005 calendar is a collection of images from Magnetic Island in the Great Barrier Reef Heritage area of Australia. It highlights the special nature of the reefs and promotes Reef EcoTours. It is printed at A4 landscape size, on 160gsm gloss paper and spiral wire bound along the top edge. It sells for \$22 wholesale, \$25 retail which includes postage.

magnetictimes.com






U.S. National Parks

Diving and Snorkelling the National Parks A travel companion for diving and snorkeling in the National Parks. by Daniel F Lenihan, Paperback: 272 pages, Fodor's Travel Publications; ISBN: 0679033866


£17.35 (Sales of this book help to support the National Parks). Essentially a companion for divers and snorkelers which explains how and where to dive. It also details things to see and do for non-divers. The guide covers the North Atlantic, North Carolina Parks, Florida Parks, Virgin Islands, South-Central, Great Lakes, Rocky Mountains, Pacific Northwest, California, Hawaii, Pacific Territories and Alaska. It includes shipwreck diving off Cape Hatteras, Isle Royale, Fire Island, and elsewhere; kelp forests in the Channel Islands; and underwater geysers in Yellowstone. Also underwater archaeological sites such as remains of Spanish galleons in the Dry Tortugas, a Union warship off Cape Hatteras, and a ranch house in Lake Amistad. www.amazon.com



interested in learning about these specialties prior to enrolling in training. The underwater portions of the wreck diving program were shot on the wrecks of the Yukon and Ruby E, off San Diego's Mission Bay.



Essentials of underwater photography Robert M Jackson, Hardcover: 88 pages, Best Publishing Company; ISBN: 0941332772. \$21.00. www.amazon.com Underwater photography is challenging, even in the age of autofocus and TTL cameras. This book illustrates these concepts with brilliant color photographs, each of which is accompanied by an explanation of exactly how it was accomplished. This book stresses basic knowledge needed to produce high quality images. Both beginning and experienced underwater photographers will benefit from the presentation of practical suggestions and realistic solutions for making photographs with housed 35 mm cameras, macro or wide angle lenses, and strobe lighting. A glossary of important photographic terms is included, as well as straightforward and comprehensive explanations of useful optical concepts, lenses, cameras, film and



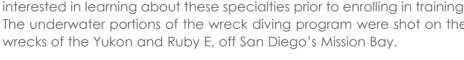
As the author says, it is the rare diver who has never been disappointed in a dive site because it did not contain the variety of plant or animal life that he or she had hoped to see. One of the purposes of this book, therefore, is to help you to select dives sites based on a knowledge of the environment and of the plant forms and the vertebrate and invertebrate populations to be found here.


The data for each dive site is divided into four sections: habitat and depth, dive profile, directions, and hazards. Apart from information about a specific site there is also much of general interest to be found here. All-in-all, then, this guide would be a very useful addition to the library of any enquiring and adventurous diver. First published 1988.



The Simple Guide to Boat and Wreck Diving, 45 minutes, Hammerhead Press. \$17.95. www.hammerheadpress.com. This video provides divers with important insights, tips and details about boat and wreck diving. Filmed by Steve and Kristine Barsky, it contains extensive information on diving from large charter boats, small boat operations, wreck diving gear, and wreck exploration. The video is an ideal supplement to any training agency's educational programs, or as a stand-alone introduction for new divers who are

X-RAY REVIEW





Global

Underwater

Explorers

2005 Calendar

Diving the San Juans

This, the first of a series of detailed practical guides to diving locations, covers over sixty dive locations within the San Juan Islands. It is fully illustrated with plant and animal life native to the Puget Sound area. Each well documented and mapped location provides an abundance of sites to choose from.

Movies

8



lifeaquatic.movies.go.com

The Life Aquatic

Internationally famous oceanographer Steve Zissou (Bill Murray) and his crew, Team Zissou, set sail on an expedition to hunt down the mysterious, elusive, possibly non-existant Jaguar Shark that killed Zissou's partner during the documentary filming of their latest adventure. They are joined on their voyage by a young airline co-pilot who may or may not be Zissou's son (Owen Wilson), a beautiful journalist (Cate Blanchett) assigned to write a profile of Zissou, and Zissou's estranged wife and coproducer, Eleanor (Anjelica Huston). They face overwhelming complications including pirates, kidnapping, and bankruptcy. 1 hr. 58 minutes


media Books, Film, DVDs,

Dive Destination Guides

Dive Destinations 2005 + Caribbean Wreck Heaven Dive Destinations + free DVD Filmed and produced for Sport Diver by former BBC newsman John McIntyre. Obtainable from www.divedestinations.net £8.95 + p&p. Dive Destinations 2005 covers more than 70 destinations and offers comprehensive information on climate, entry requirements, currency, language, electricity supply and so on, as well as details of the countries themselves and the types of diving you can do. The DVD, Caribbean Wreck Heaven, visits nine islands and explores more than 30 wrecks. Among the vessels dived on the DVD are the enormous Bianca C - the Titanic of the Caribbean - and the huge Spiegel Grove, alongside the Rhone, the Stavronikita

and the James Bond wrecks. The DVD also contains an eight-minute bonus feature titled Shark Frenzy, which sees John get in the thick of a hectic shark feed in the Bahamas.







Tsunami Man: Learning about killer waves with Walter Dudley, by Anthony D. Fredericks, Paperback: 96 pages, University of Hawai'i Press; ISBN: 0824824962. £9.50. Filled with dramatic photographs and accounts of tsunami survivors, this book addresses the how and why of tsunamis, their impact on human lives and the way which information about these so-called killer waves is shared throughout the world. Young readers are also given an inside look at the life of a working scientist.



Sharks of South Carolina



Silent Hunter III, Simulation, Ubisoft

Entertainment, £29.99, available: 17/03/2005. The king of submarine simulations returns with an all-new 3D game engine, new crew command fea-

Games

tures, and more realistic action than ever before. it's stalking destroyers or hiding from depth charges, players of your favorite sharks in two different features Command the cunning and deadly U-boats of the will experience their own personal war story. The spectacular scenes. The "Open Water" tank allows our menacing sharks circling-in, and North Atlantic and experience the tension-filled atmos-graphics, multiplayeroptions and suspenseful game play com-free movement of the sharks around your underwater reef complete with a sunken phere of a WWII submarine movie. The game includes bine to create the most impressive submarine simulation ever. position and you will swear you feel those galleon, reef fish, and perhaps a few

a career campaign, patrols that have both single www.silent-hunteriii.com or ve3d.ign.com

Silent Wrecks

The Silent Wrecks of Kwajalein Atoll Video film, 55:30 minutes, Produced by Oceanic Research Group, \$24.95 plus \$3.95 shipping (USA), \$7.95 shipping (outside the USA). NB this video is available in NTSC only. In 2000, members of Oceanic Research Group, along with history and dive specialists, filmed the underwater sequences for their full-feature documentary, The Silent Wrecks of Kwajalein Atoll. During the Second World War, Japanese and American forces fought for control of the Pacific. Kwajalein Atoll, part of the Marshall Islands, saw several battles during which many ships and planes came to rest on the floor of her lagoon. This film examines the battle for Kwajalein through the

underwater wrecks of those battles. www.ocean-

icresearch.ora



Sharp Sharks

Charles Farmer, 160 pages, South Carolina Department of Natural Resources. It is available free of charge through the Department of Natural Resources. For the location of the DNR office call the DNR's switchboard at (843) 953-9300 or visit saltwaterfishing.sc.gov. To receive a copy by mail, send a check for \$2 (postage) payable to the SCDNR, P.O. Box 12559, Charleston, SC, 29422-

2559. This is the first comprehensive guide to shark species in the state. Included in the guide are 160 pages of information, a description and overview of 13 families of sharks and 39 species presented individually with illustrations pointing out the key characteristics essential in the identification process, along with other key infor-

mation. The guide also delivers a message on the conservation of sharks.

www.lowcountrynow.com

Environment

A practical guide to good practice

Managing Environmen-tal Impacts in the Marine Recreation Sector. This guide can be downloaded for free at www.coral.org Marine recreation providers, such as companies that operate snorkeling and diving, whale watching, boating, jet skiing, and recreational fishing excursions, have a major influence on how tourist activities impact the natural and cultural resources in popular coastal tourism destinations. Tourism companies are recognizing that they can contribute to marine conservation and

the economic development of local communities by working with marine recreation providers that adopt environmental and social good practices. To consolidate the extensive information already developed by various organizations regarding good practices within the marine recreation industry, a common supply chain management tool has been developed. This tool will provide a central reference on good environmental and social

practice from marine recreation providers for the corporate community to use during purchasersupplier business processes.

Pro-Active Posters & PDFs

The NOAA Fact Sheets and Public Service Announcement Poster Project was designed to create public awareness for long-term conservation of coral reefs and to educate tourists and other groups that visit the reefs. To download your FREE fact sheet in pdf format, click here: www.

icran.org/pdf/ICZMsm.pdf or visit: www.noaa.org



Screensaver

and historical Sharks, Terrors of the Deep. Entertainment an inspecmissions, a mis- Software, Prolific Publishing, Inc. \$19.95 tion. The sion editor, and when ordered on-line from www.lifeglobe. "Fantasy multiplayer fea- com. This special beta release of Sharks, Them e ture. Whether Terrors of the Deep includes 11 species Park Reef"

massive tails brush you as they cruise by for other surprises. dl.aaascreensavers.com



INTERNATIONAL ASSOCIATION OF HANDICAPPED DIVERS

Fraser Bathgate

Inteview by Gunild Pak Symes
Photographs courtesy of IAHD & Flemming Thyge

Fraser Bathgate, Vice President and Director of Training for the International Association of Handicapped Divers (IAHD), tells X-RAY MAG what drives him to dive off his wheel-chair and into the depths of the underwater realm, why he wants to teach other disabled people how to dive and abled dive instructors how to use alternative approaches and teaching methods that encourage disabled individuals to take the plunge.

Tell us about yourself and the organization... The IAHD was set up to help

train people in scuba diving that weren't able to go through the normal instructional methods with some of the major training agencies. We felt that was the wrong thing, so we wanted to introduce a method of teaching that would mean there was no



exclusion for a lot of people that are excluded anyway. It wasn't just people with spinal injuries in wheel chairs, but also people with cerebral palsy, Down's syndrome, muscular dystrophy and spinal bifida... things like that which means that we get the freedom that everyone else experiences.

Also one of the benefits of water

is that it is a great
therapy anyway, and
also leaving the wheel
chair behind. It's the
only sport where we
can leave the wheel
chair behind. The
other great thing is
it's also the only sport
where we can go
into a shop and buy
straight out of the
shop. We don't have

to have things custom made. The only thing that we do have

to have custom made anytime is a wet suit because obviously body shapes are different. But everything else can be bought directly from the shop, so they're not being penalized for having a disability.

Fraser Bathgate

And how did you get involved with IAHD? I had obviously been, being in a wheelchair myself, interested in trying to give something back to the diving community which we felt was very, very important because a lot of times divers tend to take out, they don't actually give back. And I felt it was important to try to give something

back to the diving community as a whole.

Was your disability something that came later in life? Yes, I had a climbing accident. I was never a diver before, so I was the first person in the world in a wheel-chair to qualify as an instructor. So that is unique.

And how did your teachers respond to you? It took me a long time to find

someone who would be willing to teach me. When they did finally start to teach me, it was found that I could do just about as much as everyone else in the water. In fact, at certain points I could do things slightly better because my mobility came back when I was in the water, so it is like you are

The International Association of **Handicapped Divers** (IAHD) is a non-profit organization that organizes training proarams for disabled divers. The organization offers a range of courses on different subjects very much like the PADI-system of diver education. You can read more about diving for disabled people at IAHD's international website:

www.iahd.org

Fraser Bathgate will be at the January 2005 Danish Dive Show in Copenhagen where IAHD will run a training program over the weekend. To register for the course, contact Flemming Thyges at: www.thygesdykkercenter.dk

able bodied again. It's good.

So, you felt happier down in the water? I felt a lot happier, a lot safer and a lot more comfortable in the water.

Do you have pain above water and then less under? I know that some people that we have worked with have had things where they have pain on the surface, but when we take them under the water, the pain reduces. We





53 X-RAY MAG: 3: 2005 EDITORIAL FEATURES TRAVEL EQUIPMENT & NEWS ECOLOGY PROFILES PORTFOLIO CLASSIFIE



Fraser Bathgate is the guest instructor of the specialty courses offered at Thyge's Dive Center in Copenhagen, Denmark

Bathgate

use a specific program that all of our students can breath nitrox 36 which assists the breathing rates and keeps them warmer for longer.

How does IAHD help dive centers develop programs for disabled divers? We run training programs to train instructors to work with people with disabilities because it not just being able to work with them but also really understanding the different types of disabilities, how to look after them under the water, how to get them to achieve as much as you possibly can. So what we do when we run a training program, we do not only look at just the instructors, we look at the training facilities. We look at the swimming pools, we look at their dive sites, and we look at if they want to take them away on holiday all these sorts of things. So it assists them in becoming more of accessible center.

So it is a very collaborative process? Very much so.

Do you have doctors involved?

We got a medical board with people who advise us. If we have a problem, we can go to them and they will advise us on different disabilities. Also we have people that are involved in sort of a board of recommendation, which assists us in doing new ideas and new programs and things like that.

So you really have some strong guidelines and criteria?

Very much so. Also we are recognized by most of the major training agencies as well as carving a link with DAN (Divers Alert Network) where they recognize our programs. We are working with people with disabilities.

So, if an owner/director of a dive center like for instance, Flemming Thyges of Thyges Divecenter in Denmark, wants to

set up a program for disabled divers at his or her location, what do they have to do first? Well, Flemming has fortunately done one of the training programs with us and that's really good. What it means is that now he looks at the rehabilitation centers that are in Copenhagen. We made links the last time I was across there, at one of the centers, and they want to introduce it to their people as well. To get it going, I am coming back to do the Danish Dive Show and we are going to take some people in the tank at the

And also we will have this new propulsion vehicle that we have been working with the manufacturers of, so we will be able to showcase that. Because we work with a lot of the manufacturers as well in making the equipment that is more user friendly.

dive show so we can get them in the

And what does this propulsion vehicle do for disabled divers?
It straps to the tank and it's got an on-off button, so it can just push them through the water, so they don't have to worry about swimming as well.

So it just opens up a whole new world for disabled individuals? You've got a three dimensional world that give you a freedom that you don't have on land. And you can do all the things that used to be able to do but you can't do on land anymore.

I guess you've got a lot of happy divers coming out of your programs?

Oh, yes a whole lot of happy divers! This is one of the only things that keeps you going, you know, because even when things are very difficult, you just do one of these sessions and it makes it all worthwhile.





Fun & Safety Signing Standard Edition E-book

Leam UW SIGNING ANY SEASON!!!

Approved for Sufety Signing Diver specialty course by PADI, NAUI, SDI, SSI, YMCA, & IAHD Recommended by HSA

E-book on CD

Files are reatable & primable from most computers worldwide. Files are in PDF format. Use free Adobe Acrobat Kender to access these files.

SenSigns, Inc. www.SenSigns.com info@SenSigns.com Phone & Fax: 727.518.7152 10365 Ulmerzon Road, #170 Largo, FL 33771

Do you meet a lot of resistance?
From people that don't understand what we are doing – those who say, "You shouldn't have to be doing this." And we say, "Well if we don't do this, are YOU going to take them in the water?" And they don't look at that idea. So, you know it's making sure we get the word

profile

out to as many people as possible and take as many people as we know diving.

Do you work with governments or ministries? Yes, we have in the past because we have been invited to work with various countries especially in the developing world, as well as the Cayman tourist authorities like the Maltese tourist authority, the Seychelles, working with the Key Largo chamber of commerce in Florida. Setting people up like Flemming in Denmark to promote it because he is very enthusiastic and doing a lot. He will become our representative in Scandinavia, so anybody in Scandinavia who wants to work with us can contact him.

When did you start your with IAHD? I came in its second year. It's been going on now for 11 years. When I came on, I started developing different things and then, when a new CEO came on board, we were able to expand the programs that were available to everyone a lot faster. So, we have things like surface support specialists, nitrox program, two new pirate fish diver and recon diver. The Pirate fish diver is for people with a mental age of 12. And they collect six pieces on a treasure map and complete skills to get to the treasure chest.

That's a wonderful idea. So, you work with three different sectors: the government, business sector and the health community. Which one has been the most helpful to your organization so far?

They are all very much the same... because initially there was a lot of resistance from all of them but now that they understand what we are trying to do, that makes it all a lot easier for us to promote it and be a lot faster and promote it a lot faster.

Bathgate

How about the handicapped community themselves? The handicapped community themselves were very wary, a little bit at first. They didn't believe that it could be done; they didn't believe that we could work with these people, but now that we have proved that you can do it, then it's a lot better

And now they are much more excited to try it. Yes, especially when we can get people into the water, then it's a lot easier for us to promote it. It makes it a lot easier to work with and a lot more people will become involved with the program especially in the states. We are hooked up with the Miami project. We are hooked up with people up in University of Washington in St. Louis, Missouri. We are hoping to expand into Boston and places like that.

Do you get parents involved with their kids? We try to but sometimes the parents can be a bit of drawback. So this is why we developed this program, surface support program, so we can use them to assist rather than get in the way all the time.

So, if I am a disabled child or teenager who want to learn how to dive, what do I do first? You'll want to get in touch with us. Go onto our website and click under "Instructors" and it will tell you where the instructors are and you can contact them directly. And if you can't find one to contact directly, then you can contact the head office and we can see if we can organize something and get an instructor as close to you as possible.

Where do you want to be in 5 to 10 years? Retired would be nice. (Laugh) In 5 to 10 years, I would like to see that we have a large instructor base that is willing to work along side us and sup-



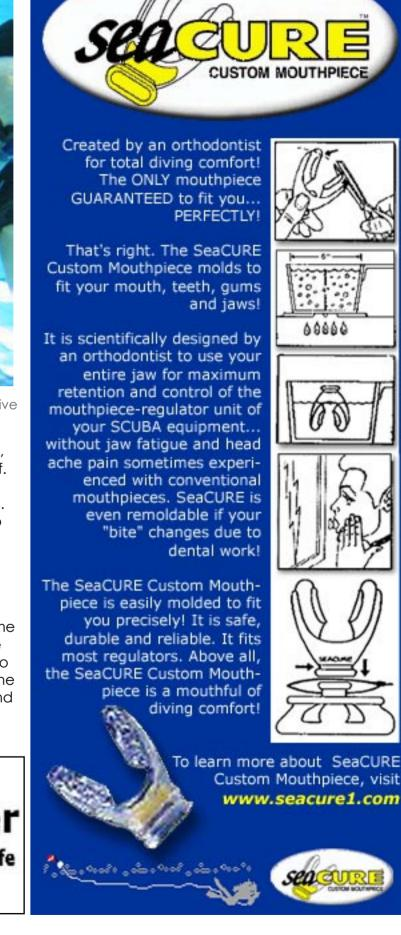
Instructors learn teaching methods for individuals with disabilties who want to learn to dive

port what we do and actually help out in testing some of the new stuff we are working on. Get the scientists involved and the medical community to help promote us.

We are getting into a lot more developing of programs to assist people and give them more of a challenge. Because it is student-led and not instructor-led, you keep on presenting things for the divers to try, it gives them a hunger to try more new things. Maybe not just diving, but perhaps trying another sport that they had never thought about. And hopefully it will open up the whole of the market. Also the community in which they live in will become a lot more open as well.

How do you do this financially?
We are looking for support. Right now, it's just a lot of good will on our behalf.
Because we are non-for-profit organization, no one is being paid to do this.
We are trying to develop programs to be better for everyone.

Have there been any documentaries made or media coverage done on your programs? Yes, actually a documentary film has been made about me and how I got to where I am. And we are hoping the media will come out to meet us and cover our programs at the show. It's my first Danish Dive Show and I am really looking forward to it. ■







55 X-RAY MAG : 3 : 2005 EDITORIAL FEATURES TRAVEL EQUIPMENT & NEWS ECOLOGY PROFILES PORTFOLIO CLASSIFIE


Wiecks Got that sinking feeling again?



Wreck



Text edited by Peter Symes



"Surrender of the 'Tennessee,' Battle of Mobile Bay" Line engraving after an artwork by J.O. Davidson. The Ironclad Chicasaw, which has now been rediscovered, is seen in the lower right corner

A surprising find. Beneath the turbid waters of the Mississippi River, archeologists have stumbled across a rare find: The remains of a Civil War ironclad. The USS Chickasaw, which played an heroic role in the Battle of Mobile Bay, has been rediscovered in a graveyard of shipwrecks upriver from New Orleans' French Quarter.

1864 The story of the USS Chickasaw, which is now the only known Milwaukee class ironclad river monitor left, is one of fame and ignominy. Six months after being commissioned into the Union navy in February 1864, the Chickasaw entered the Civil War as one of four

monitors covering Rear Admiral David Glasgow Farragut's entry into the torpedo-filled Mobile Bay. After a fierce battle at Fort Morgan, the fleet made it into the bay to then face the CSS Tennessee, a Confederate ironclad. In the ensuing battle, the Chickasaw was credited with hammering away at the Tennessee with its guns.

1874 At the end of the war, the Chickasaw saw no more action, and the Navy decommissioned it in 1874. In the ensuing years, it was made into a coal ferry, and later, it carried railroad cars across the Mississippi in New Orleans. It was fitted with side-wheel propulsion.

1944 During World War II, the country kept the heavy-duty Chickasaw around just in case German saboteurs destroyed the Huey P. Long bridge across the Mississippi. The vessel was never needed to carry goods and trains across the river again, and its owners sank it. The Chicasaw was designated as shipwreck No. 2, and was put to rest in 1944 at the spot on the river with 19 other outdated and unusable vessels and barges. It has since been forgotten.

2004 The Chickasaw was rediscovered during recent survey work by the Corps of Engineers to stabilize the bed and bank of the Mississippi near the shipwreck graveyard. "The propeller shaft is the only thing that looks like it did under Eads," said archaeologist Joan Exnicios who works for the U.S. Army Corps of Engineers in New Orleans, about what remains of the Chickasaw. Officials said raising the vessel would be too costly, but rock will be placed around it to keep the vessel from moving.



Rogue divers raid war grave wreck

Wilhelm Gustloff gets stripped

It is not well known, but the the worst disaster in maritime history was the sinking of the German liner Wilhelm Gustloff on January 30, 1945. As many as 10,000 people, mainly civilians, were aboard her when she went down one winter's night in the Baltic Sea, sunk by Russian torpedoes.

By the end of 1944, as Russian troops were pressing westwards and closing in on Danzig on the Baltic (today's Gdynia in Poland), mass evacuations took place before the Russians arrived. As many as 60,000 people crowded into the

harbour. As soon as the gangplanks were in place, people surged onto the ships. So many got on that the rescue equipment, lifeboats and lifebelts, were hopelessly inadequate. Yet, the Wilhelm Gustloff set off with only a minesweeper escort. Several hours after leaving the Gulf of Danzig, passengers aboard the Wilhelm Gustloff may have thought that they were nearing safety. But that night the ship was attacked between Danzig and the Danish island of Bornholm.

It was torpedoed by the Soviet submarine S-13, commanded by Aleksandr Marineskom, and took three direct hits. As many as 9,000 or perhaps even 10,000 people perished in the icy waters. Fewer than a thousand were saved. The immense size of the ship and the location at a depth of 50 m makes her a very attractive wreck. Unfortunately, it also attracts rogue divers hunting for souvenirs and items that can be sold.

The great wreck which is also a designated gravesite for all those who perished with her, has gradually been stripped of everything from its portholes to its wash basins. Many of the divers are encouraged by rumours that items such as ashtrays and bed linen from the ship are regularly snatched by German collectors "for the price of a Mercedes."

For the full story, see: www.patriot.dk/gustloff.html

58 X-RAY MAG : 3 : 2005 EDITORIAL FEATURES TRAVEL EQUIPMENT & NEWS ECOLOGY PROFILES PORTFOLIO CLASSIFIED

wrecks





Looters of sunken treasure


subject to \$100,000 fines

Great Lakes: N.Y. Divers have found the shipwreck of the Etta Belle in the frigid waters of **Lake Ontario**

The Etta Belle sank in 1873 in relatively calm weather. The oak-hulled schooner sprana a leak just under the waterline on the port bow. After an hour of frantic pumping, the captain and his crew

gave up, retreating into a small yawl for an eight-mile row to shore. It took them several hours to reach the shore, accord-

Two-masted schooner



ing to newspaper accounts at the time. Their escape was evidently hasty, because none of them retrieved any possessions. One crewman even arrived at Sodus Point stark naked.

The Etta Belle, now rests in 200 feet of water off Sodus Point, where it was

> recently found by found by two Rochester divers who specialize in hunting Lake Ontario shipwrecks. It is the oldest caraocarrying schooner found on the southern shore of the lake. It's also one of just two that are fully preserved. In 1971, two divers found the St. Peter,

a pristine wreck, near Pultneyville, Wayne County. Its full load of coal is still visible, bulging from two cargo holds, and coated with zebra mussels. Fewer than one thousand shipwrecks are thought to repose in Lake Ontario, and only about 200 have been explored by divers.

Well preserved Lake water can get so deep and cold that some wrecks "are like ships in a bottle," said Great Lakes historian Brendon Baillod. A pair of British warships near Hamilton, Ontario, sunk in a gale in 1813, are so well preserved in 300 feet of water that "they could easily be refloated and sailed," he said.

About five shipwrecks a year, on average, are found on the Great Lakes. There are an estimated 6,000 altogether — most of them in lakes Erie, Huron and Michigan. The discovery of the Etta Belle had only "modest" historical value. But it is important in Lake Ontario, where there are very few wrecks to begin with," said Baillod, whose web site includes a database of sinkings and sightings on all five lakes, aoina back to 1679. ■

Footage from dives on the Etta Belle can be found at this link: www.shipwreckworld.com

NS Savannah, the world's first and only nuclear passenger ship, now rusts with Ghost fleet

The N.S. Savannah was the world's first nuclear-powered cargo/passenger ship. First proposed in 1955. the Savannah was part of President Eisenhower's "Atoms for Peace" initiative. Congress authorized the construction in 1956 as a joint project between the Maritime Administration of the Department of Commerce and the Atomic Energy Commission. Savannah was launched in March, 1962. Designed to carry 9,400 tons of cargo, 60 passengers and 124 crew, N.S. Savannah was capable of cruising at 21 knots and traveling 336,000 miles on a single fuel load. In 1972, N.S. Savannah was decomissioned in an effort to reduce spending by the Martime Administration, From 1985, N.S. Savannah was stored near Patriot's Point Naval Museum, South Carolina until, in 1999, when she was moved to James River Merchant Marine Reserve Fleet near Newport News, Virginia.

After 10 years of riding out storms and decaying with age, the Savannah is finally receiving some attention. Conaress, for the first time, has allocated money to begin the ship's decommissioning. The \$2 million is part of the omnibus spending bill that Congress recently approved.

The government overseer of the Ghost Fleet, the U.S. Maritime Administration, has a five-year \$25 million plan to remove the defunct nuclear reactor still within the Savannah's belly and purge all remaining equipment, hoses and gaskets tainted with radioactivity.

In the early days of divgraves; and it will go a ina, treasure hunters ina archaeoloaical sites," armed with underwater blowtorches prowled the waters outside Charleston Harbor for the H.L. Hunley. hoard these vessels, but to protect the sanctity of They planned to cut it up and sell souvenirs of the war araves first, and then Civil War submarine, and perhaps even the bones and aet the most out of of her crew, to collectors

There was a time when such looting was pretty

common. Now, with legislation that just passed Congress, federal agents can seize a treasure hunter's boat and fine him \$100,000 for mining the government's archaeological gold. Bob Neyland, head of underwater archaeoloay at the Naval Historical Center and the Hunley project coordi-

around the globe.

nator, said that the new Sunken Military Craft act was forced by rapid advance in shipwreckhunting technology.

"This will go a long way to protecting war

long way toward protect-Neyland said." The idea is not for the government to to learn from these wrecks them."

The act covers thousands of wrecks in foreign waters around the world.



Hunley submarine immersed in refrigerated storage tank at the WLCC upon recovery. From Friends of the Hunley www.hunley.org

It was part of the massive 2005 National Defense Authorization Act, a \$420 billion piece of legislation that covers nearly 20 percent of the federal budget.

State Archaeologist Jonathan Leader said the new federal law is aimed directly at those looters and others with nefarious intentions. "Obviously they are not just going after people who stumble upon these wrecks." Leader said. "The real issue is people out for agin or profit off these wrecks. I have no sympathy for those people and am glad this

is being done."

The law applies to any vessel built for military purposes, but not to commercial or merchant vessels. Courts have generally upheld these rights anyway, but the new law eliminates any auestion of salvage rights for military ships. James Hunter, a Naval Historical Center archae-

ologist also working at the Hunley lab, says it's an issue that comes up more often than many imagine.

See www.hunley.org ■

X-RAY MAG: 3: 2005

EQUIPMENT & NEWS

Correct Weighting: What it is and how to get there...

Regardless of the type of dive, shallow non-deco recreational dive or the 120 metre deep mix wreck dive in the Atlantic, correct weighting will increase the safety and comfort of any dive tenfold. However, it is often the case that not enough emphasis is put on correct weighting from the very beginning, i.e. at the Open Water course.

Text by Leigh Cunningham There are indeed many instructors that do emphasise the importance of correct weighting, discussing, differing amounts of lead based on the thickness of the exposure suit, wet or dry, salt versus fresh water environments, aluminium versus steel tanks, positioning of lead to increase stability, lead bricks on a standard weight belt, soft shot weights in pockets on a belt, a harness belt system (very secure), ankle weights for those in dry suits and

auick release

pockets on a

BCD. This is all

good, keep it

up!

Unfortunately, with some students, due to the stress of breathing underwater for the first time, good training and advice tends to go in one ear and out the other. By the time divers (who will naturally have inappropriate breathing techniques initially)

have cracked the breath-

ing pat-



instructor had to say about correct weighting in the first place.

The Open Water Instructor, myself included, also generally overweight students during initial con-

hallow

rapid

an over

weighted

diver

fined water sessions to keep them steady on the bottom, particularly where confined water sessions are carried out in a they sea water environment, in order to carry out required skills, without having students floating to the sur-

the course is to keep them over weighted during the whole course. This is, obvi-

have forgotten what the real world, where you have five days to do an Open Water course, this is sometimes the case.

Students rarely learn how to breathe correctly underwater during the open water course, and

for some it will take hundreds of dives before they get it right. But it is breathing the key to correct weighting; a slow deep, controlled breathing pattern, so until you have this, you're wasting your time. Practice more, or take up golf!

face, left right and centre. Once you have the cor-Sometimes, the only way to rect breathing pattern the get some students through steps to correct weighting are easy. So once again regardless of the type of dive,, the single tank nonously, not ideal, but in the deco dive, or the 6 tank ria

in 150 metres. The end goal is the same.

We should be carrying enough lead to keep us at the shallowest stop depth at the end of the dive whether it's the 6 or 3 metre stop on a deco dive, or the safety stop at the end of the non-deco dive - with the BCD or wing empty. The over weighted diver, will find buoyancy control harder, the under weighted run away ascent.

Bearing in mind that compressed gas has support team to attach weight, dives will

always start with the diver slightly overweight, at the beginning of the dive, the dearee of overweighting for the non-deco single tank diver will

be minimal. For the tech diver, on the deep mix dive, the degree of overweighting will vary more dramatically. This is based upon a number of factors, i.e. how many tanks is the diver carrying, hence the difference in compressed gas weight at the beginning of a dive compared to gas weight (with low gas pressure) at the end of the dive. In some extreme diver, could end up with a cases, where the diver is carrying multiple tanks, he or she might opt for the

Leigh Cunningham is the technical manager and TDI Instructor Trainer for Ocean College, Sharm El

Probably best known for

his records - Leigh once

held the record for the deepest dive in the Red Sea - and attempts of reaching extreme depths, he also has a wide range of teaching credentials to his cur-

TDI instructor trainer, DSAT Tech Trimix instructor, PADI MSDT IANTD Technical diver instructor

CMAS 3 star instructor.

Sheikh.







Weighting

X-RAY MAG: 3:2005





Many tanks compound to the weight issue. Leigh Cunningham in the Red sea with big tank setup

drop weights on the rig during the ascent, to avoid having to be heavily overweighted at the beginning of the dive.

The tech diver should, however, consider some extra weight, in case you need to run to a bail out/emergency plan, where you would use some of your reserve gas supply, to finish your decompression obligation, ending the dive lighter than you would otherwise be if you were running to your primary plan.

Back to basics. Think back to your open water course. At the start of a dive, your instructor probably told you to deflate your BCD completely and hold a normal breath, by which you should ideally be floating at around eye level, or, if in doubt, sinking very slowly. A kilo over, no big deal, as it is better to be slightly overweighted, than slightly under.

In a perfect world, you would have cracked the ideal breathing pattern during the open water course. If not, and you have a few dives under your belt, try it now!

The rule will work for the single tank diver regardless

or freshwater, steel or aluminium tank throughout the dive. So, here we go, all ect. For the tech diver, due to more you advanced tech divers out there, it kit and multiple tanks, the story becomes more complicated.

Steel or Aluminium? Where tech divers using steel tank configurations, the diver could be overweighted with no additional

> weight, apart from the rig and kit he or she is carrying, not only at the beginning of the dive but also at the end. Now you have two choices; Use aluminium tanks which

are less negatively buoyant, or at ing before getting wet! least mix and match your configuration, rather than having only steel tanks. If you are using a wet suit, change it for a thicker one with more positive buoyancy during decompression (shallow water). But don't forget: While a thicker the wet suit will offer more positive buoyancy during deco, the down side is that due to increased suit compression at depth it loses proportionately more buoyancy in deeper water. If you are using a drysuit, you could opt for using a suit made of crushed neoprene or a membrane type,

rather than the thicker A horizontal diver will off gas more effinon-crushed neoprene dry suit, which would

of the thickness of the exposure suit, salt also have greater buoyancy changes

looks like the crushed neoprene or membrane dry suit is the way to go. That tegically placed on the back gas and/or Have fun, and dive safe! ■

is, unless you are diving in a tropical environment, where the air temperature is hotter than your average cup of tea! In which case we are back with the wet suit to avoid over-heat-

Hm, I'll leave it up to you.

If you are using aluminium tanks all around, you may need to add weight to establish correct weighting. If so, in order to adjust trim and ensure a good div-

> During basic training the instructor often overweight the students to keep them on the bottom during first exercises. More often than not the extra weigh never comes off again

ing position stage tanks to adjust trim. Forget about throughout drop weights, you have a decompression obligation, so you will need the weight the dive, conyou started with in order to carry out shalsider where this weight is placed. low stops accurately.

The bottom line: In order to establish diver who has up to a two meter depth correct weighting, experiment with steel and aluminium tanks, and different types of weight systems. When you get as close answer. How about a V- weight placed to correct weighting as possible, your dive will be safer and more enjoyable.

Forget about drop weights if you have a decompression obligation



ciently during deco than the vertical

A weight belt might not be the best

between the back gas and back plate

and wina? Or lead on cam bands, stra-

difference between head and feet.



X-RAY MAG: 3: 2005

conservation



CLOCKWISE FROM TOP LEFT: Great white shark: Hammerhead shark caught in fishnet; Shark tails and fins for sale at an Asian market

Text by Edwin Marcow Photos by Edwin Marcow & Bite Back

ILLUSTRATION COURTESY OF FIONA'S SHARK MANIA

77 year old Tyna Webb swam religiously every day except for Sundays when she would go to church. A very active woman, she would swim up and down the coast of Fish Hoek. South Africa. where she lived. On Tuesday, the 16th of November 2004, it was to be her last swim.

Tyna was attacked by an 18 foot long (6 m) Great White Shark, the ocean turned red and she disappeared under the surface — all that was left was a little red bathing cap floating in the swell.

As unfortunate and rearettable as this attack was, it was likely that the shark chose Tyna for a number of reasons. Perhaps it had not successfully hunted for prey that day, and this was the overwhelming desire of the shark to survive, rather than a random attack by some maniacal man-eating shark.

When we enter the ocean — to sail, surf, scuba dive or simply swim — we enter another world, the realm of the shark. No one would safari in Africa on foot without a ranger armed with a highpowered rifle, 'walkie talkie' communications, a first aid kit and a plethora of

X-RAY MAG: 3: 2005

vital equipment, yet everyday, thousands of people around the globe enter the ocean, into another world without protection.

We, humankind, consider this world to be ours. But it isn't. One could argue that we enter this world on a limited visa as our visits are only fleeting. But, like tourists who enter a foreign place, when something goes wrong, as in the case of Tyna Webb, we blame the shark rather than accept that it was an accident or an act of nature. Our failure is not to use reason – but why?

The frequent sightings of large congregations of Great White sharks restina and patrolling just beyond the breakwater only a few feet from surfers who are

catchina waves on popular beaches along the Cape coast of South Africa will one day, I hope, help to reveal a more balanced image of this graceful and magnificent animal.

The irony is that sharks worldwide have more to fear from us than we do from them.

More than 90 percent of the world's shark numbers have decreased. In

Australia, the Grev Nurse shark is close to extinction with less than a thousand remaining off the Australian east coast. A similar sorry tale is that of the Canadian Porbeagle shark whose numbers have also declined by 90 percent since the 1960's. It is now on the endangered species list.

sharks are killed each year by humans in the name of progress! Ever since shark cartilage has been advocated as a 'cure' for cancer, there has been a measurable decline in shark population numbers. Progress in pseudoscience — an unproven and discredited field — has endangered the future of the shark.

Research has shown that shark cartilage taken as a supplement will not arrest and cure cancer, vet shark cures continue to be sold in many health food stores. Although it is remarkable that, unlike human beings, sharks do not acquire cancer, and that their brains do not atrophy as they age, the belief that ingesting shark cartilage as a supplement will cure or prevent terrible illnesses is irrational. With the pervasiveness of these beliefs, a great disservice is also being done to many sick and vulnerable patients who, in desperation, turn their backs on proven medicine in favor of some magical cure.

It is the power of marketing and the discrediting of science that has over-

It is estimated that tens of millions of

prized as a delicacy there. Its reputed medicinal value has helped spawn a vast industry — shark-finning. Finning by trawler boats have also helped to decimate shark numbers alobally. Sharks are caught in trawlers' nets. Then, they are hoisted onto the decks where their fins are removed and the sharks, still alive, minus their fins, are then thrown back into the ocean to die a slow and painful death. One must ask the question: who is act-

es to very real diseases.

sell for \$100 in the Far East. This dish is

ing like an animal, and who is acting with grace and purpose? If this rape of the ocean continues

unchecked, shark numbers may well fall to unsustainable numbers. Due to

turned logical and balanced approachtheir slow growth rate and low birth rate, sharks are particularly vulnerable to over Progress? A bowl of shark-fin soup will fishina.

To date, 63 countries have agreed to ban the killing of sharks for their fins in the Atlantic Ocean. This is a very positive step forward following earlier conservation bills introduced in other countries, notably South Africa, which gave protection to the Great White Shark in the early 1990's.

Sharks have outlived the dinosaurs. They have seen empires come and go. If we are to protect the future of the ocean, and in turn the future of humankind, we must outlaw shark-finning and the trade of all shark products worldwide.


If you want to help save the sharks, visit the Shark Trust at **www.sharktrust.org** or Bite Back at www.bite-back.org ■

INSET: At £3.95, Sid the Chocolate Shark



raises funds for the Shark Trust

ECOLOGY



What's hidden under the surface?

Portrait of a manufacturer





POSEIDON - GREEK GOD OF THE SEA Son of Kronos and Rheia, brother of Zeus, Hades, Hestia, Demeter and Hera, Poseidon is one of the six original Olympians. His mission is to give voice to the earth. Poseidon was commonly called the earth shaker and the earth encircler in The Iliad and The Odyssey of Homer. He pounds and shakes the earth and sea with his wrath and pleasure and answers to no one, except Zeus. His kingdom is the vast sea which he has populated with creatures of his own design. He rides the waves in a chariot drawn by dolphins but, curiously enough, his most honored creation is the horse.

History What is hidden under the surface? That was the question that a young boy named Ingvar Elfström asked himself in the 1940's. On fishing trips with his father, he used to sit and try to see the bottom of the sea. The problem was at that time and age, there was no one making diving equipment to buy. So, in order to explore that world, Ingvar decided to make his own equipment.

He made a full face mask in which he inserted a long flexible hose, which was then attached to a manual pump on the surface. When his father pumped air, the mask came halfway off and most of the air

ended up in the water. Certainly, it was very primitive equipment, but it allowed Inavar to make his first immersions under water. The first prototype of a breathing regulator followed in 1954.

Twin hose The first series of twin hose regulators that followed bore the name Poseidon Senior, and was manufactured by Ingvar in his kitchen. As it is the case with these twin hose regulators, where the combined first and sec-



ond stages were placed behind the diver's neck. the long hoses caused a considerable breathing resistance. Inquar was not happy with the design

Story

and it was clear that he had to change it. After a couple of years he started to develop a new single hose regulator together with Rolf Tistrand, on a surface who ioined the of the Earth " company in

1957. Their next product was the regulator Cyklon Junior, where the second stage was transferred to the position we know so well today — in front of the diver's mouth. Today, this model is shop for the sale of under-

they could not produce was imported from foreian manufacturers. They "We shall make equip-

ders in Germany in which they mounted valves ment for scuba in order to sell diving as long complete readyas one drop of to-use sets for scuba diving (a water remains regulator plus a cylinder). When the company grew further and began to export

bought cylin-

known as Cyklon 300 and

Cyklon 5000, one of the

real legends in the world

Valves At approximately

ners began manufacturing

valves for diving cylinders.

Aided by Inavar's good

friend, Dennis Österlund,

sales also started to take

under the name Poseidon

Sport. The equipment that

and marketed by Aqua-

off. Products were sold

the same time, the part-

of modern divina.

the production to other countries, it was decided to transfer the manufacturing from Ingvar's kitchen to a small rented garage. Then, in 1958, the first dive-

water equipment was opened in Gothenburg, Sweden. Shortly after that, shops were opened in Stockholm and Malmö.

In those years, lack of proper suits was also a problem, and Poseidon decided to expand into this area as well and start manufacturina wetsuits. The main problem was finding a suitable nonpermeable material. The American company, Rubatex produced a thick rubber material that, with a small modification. could be used in the manufacturina of wet suits.

Drysuit In 1961, Poseidon created the first drysuit. called "Narval." Before this time, all scuba divers used to dive only in wet suits or wool. Thus, when divers resurfaced, it was necessary for them to change clothes and get warm quickly at a campfire, before they put their suits on once more to dive again. "Narval" was a true gift for divers, though at depths of more than 20 meters, the suit produced quite a squeeze and became very uncomfortable. The reason why this happened was, of course, that inlet and outlet valves remained to be invented, but here, too, Poseidon was up for the job. The Poseidon company became the first in the world to develop and patent inlet and outlet valves



Neckseal

Ingvar experimented with various ways of sealina, includina one rather amusing way, where the hood of a suit had a steel band running along the perimeter of the face of the diver. This band had to be tightened so fast to ensure a good seal, that it was hard for a submariner even to hold a regulator in the mouth. It was very uncomfortable for the diver.

The next idea was sealing the suit with a neck seal, which then became another Poseidon patent. They patented the neck seal together with a hood. For this reason, other companies immediately started to copy Poseidon's neck seal, and not the integrated hood, thereby declaring that they have not broken conditions of the patent.

At that time, there were still no special materials for thermal protection of the diver or heaters for dry suits. Then, in 1963, Poseidon aot a request from the Swedish Navy. Was it possible to produce a suit that could be used for longer exposure times? After some research and experimenting with differ-



manufacturer

Poseidon today



Poseidon toda

ent manufacturing techniques, they produced a dry-suit that fulfilled the Navy's demands. The first airtight neoprene drysuit, the UNISUIT, was delivered to the Navy in 1963, the same year Poseidon started exportina.

Spacesuits When NASA (the American space agency) started the space proaram, their experts had close contacts with Poseidon in regards to the development and creation of suits for astronauts. The company quickly expanded. Ingvar bought a mobile home, which he used for tours across Europe to sell equipment. In those days, cooperation between the companies making underwater equipment was quite good, and Ingvar cooperated with Mares on developing new regulators and with Cressi Sub on creating new types of suits. At this time, Poseidon started to manufacture the first universal 300 Bar tank connector.

Ingvar's big dream was realised in 1984, when a factory fully adapted for diving equipment manufacturing was built. Ingvar Elfstrom died in 1998 at the age of 70. His life's work made it possible for everyone to explore the exciting world under the surface of the sea.

"Technica" Drysuits. The neoprene in these drysuits has fewer bubbles than conventional neoprene and the material that goes into making this suit comes from four different countries. On delivery

to the Poseidon plant in Göteborg (Gothenburg), Sweden, the material then undergoes rigourous tests on specially designed machines. Any batch that fails to meet the standards gets returned to the supplier. This test allows Poseidon to offer a 5000 dive guarantee on the material.

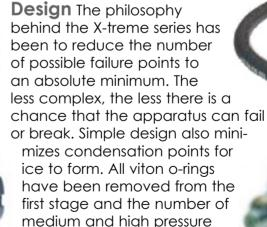
Since 1997, the firm has used a material called "toughtex," which has a top layer that is similar to

> cordura, but is much more resistant to cuts and abrasions. All the seams and the boots are designed for a lifetime of 15 years. Before the suits leave the plant, they are tested in a water tank. Poseidon makes 3000 to 4000 drysuits a year, an estimated 8-10 % of all the drysuits in the world. The company's list of customers includes the armed forces of Germany, Norway, the United Kingdom and the United States, as well as the offshore oil industry in the Northsea and Alaska.

X-Stream is the lastest generation of Poseidon regulators. Before creating this series of regulators, Poseidon undertook an exhaustive analysis of future market trends and requirements. On the basis

of the estimated prospects, Poseidon then began development and manufacturing of a completely new line of regulators intended for professional military divers, trimix-deep divers, technical divers, icedivers and cave-divers. New





lators come in three models for use with

are all certified towards the extremely

ards and have been approved by the

The "X-Stream TRIMIX" is, as the name

implies, the model intended for use with

certified to meet the professional stand-

ard NORSOK (Norway) in which the reg-

ulator must guarantee failsafe operation

at a depth of 200 meters. The "X-Stream"

DURATION" is intended to be used with

gas mixes containing up to 50% oxygen,

whereas the "X-Stream DECO" is meant

stages have a modern sleek design, an

uniquely small size and weight, are com-

fortable and reliable in use, and simple

for use with pure oxygen. All second

trimix and heliox mixes. This regulator is

trimix, nitrox and pure oxygen. They

demanding CE and EN 738-1 stand-

Swedish navv.

to service.

One of the other design decisions was to use no less than 74 apertures (instead of one, as in all more primi-

ports are reduced.

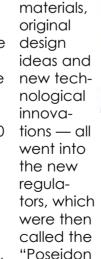
"It is not our task to produce the cheapest equipment. We don't aspire to make to make the biggest possible production. Our purpose is to produce the best quality scuba diving equipment in the world"

Stefan Jennefalk, Poseidon

tive models of regulators) through which the can gasses pass, mix and get their relative speeds reduced. It has a balanced diaphragm where the valve is a big smooth ball, which essentially acts as a new anti-freeze system, ensuring the operation of the regulator even at very low temperatures.

Poseidon makes 25,000 regulators and 30,000 medium and high pressure hoses a year. Their kevlar high pressure hoses, which are designed for 1200 atmospheres, are still





X-STREAM."

These regu-





62 X-RAY MAG : 3 : 2005 EDITORIAL FEATURES TRAVEL EQUIPMENT & NEWS ECOLOGY PROFILES PORTFOLIO CLASSIFII

manufacturer



Poseidon

to be tied into knots without affecting their performance. One major characteristic about Poseidon is that there are no differences in standards between the equipment intended for 300-meter commercial divers and that intended for 10meter amateur divers. All equipment that leaves the plant does so under the trademark "Poseidon."

Today, their trademark with the whale on a trident is well-known and enjoys a well-deserved reputation for quality all over the world. With only forty employees, Poseidon makes and exports production to forty countries. It has a very rational and effective manufacturing plant and remains committed to continued scientific and technological development — to always keep Poseidon at the forefront.






Top quality MPV modular multipurpose valves; Stefan Jennefalk; Assorted parts; The Swedish King, Carl Gustov; Poseidon Headquarters in Gothenburg, Sweden





In next issue:



ADMAT is back in action. this time in the Philippines where we have organised a maritime archaeological survey-training project in a beautiful and historically significant area. BSAC. the British Sub

Aqua Club, have asked us to run this as an expedition, which we are, but as it is an ADMAT project it is open to all as usual.

text by Peter Symes photos courtesy of A.D.M.A.T.

The Philippines were an important I trading centre for the ancient Chinese and the Spanish, but many ships perished in typhoons that still rip through here part of the year. Maricaban Island was used as a safe anchorage as vessels sort refuge from the tropical storms. This is a unique opportunity to join a maritime archaeological training expedition. The expedition will be conducting an archaeological training survey, to solve the mystery of why 16th century Chinese pottery shards are being found off the beach. We will be training the team how to use side scan sonar, magnetometers, and traditional survey techniques.



4 X-RAY MAG : 3 : 2005 EDITORIAL FEATURES TRAVEL EQUIPMENT & NEWS ECOLOGY PROFILES PORTFOLIO CLASSIFIED



Join ADMAT on an archaeological underwater survey expedition in the Philippines

Two teams of 15 divers/students will be taking part in this exciting expedition from 16th - 30th April and 30th April - 14th May 2005

Full details about this expedition, and how to apply to be a member of it, can be found on ADMAT's Web site: www.admat.org.uk.

Contact person is Dr. Simon Spooner, e-mail: simon@admat.org.uk Tel: +44 (0) 20-8399-1284.

Dansk kontakt er Christine Nielsen som kan nås på christine@admat.org.uk

the beach. The eight rooms are double or triple occupancy with single beds, wall fan, toilet and shower. The ocean is just a few meters away, with two small islands a few hundred meters away in the channel, making a superb relaxing

A special weekend trip to Coron Bay is planned, for those who want to do

large wreck diving. This will be in the middle weekend of each trip. The WWII wrecks in Coron Bay have been one of the Philippines' best-kept diving secrets. In September 1944, Admiral "Bull" Halsey stumbled on a camouflaged Japanese fleet ahead of the US landing on Leyte. Carrier-based bombers sank 24 vessels. leaving a ghost fleet of Japanese hulks



The Anglo~Danish Maritime Archaeological Team, or ADMAT for short, is a non-profit organisation set up to investigate, promote and protect historic shipwreck sites through field projects and education. Their projects are carried out as field schools and are also open to qualified divers, who are trained and under guidance of experienced staff.

A.D.M.A.T.

ADMAT was founded by Dr. Simon Q. Spooner from England and Christine Nielsen from Denmark, hence the name Anglo~Danish. During work on historic shipwrecks in the North Coast of the Dominican Republic, they realised the great need for maritime archaeological work to be carried out, to protect shipwrecks from damage by looters and weather, and to investigate the shipwrecks in most danger in coastal areas. Also they recognised the need to make it possible for archaeological students to get hands on practical field experience, as well as informing the general public about the wealth of historical information lying at the bottom of the sea, and the importance of protecting it. Since the beginning of ADMAT, many individuals as well as organisations and museums from around the world, have volunteered to assist ADMAT in their endeavour.

www.admat.org.uk/phil1.htm

All archaeological training will be given to the expedition members. including ADMAT's own Underwater Survey Diver course Pt 1&2, Proton Magnetometer Diver Course (both PADI SDC unique to ADMAT) and various relevant archaeological courses will also be run. These are very practical courses, with as much diving as we can do, this is not a beach holiday. Most of the survey site is approximately 10 metres deep, although some areas may go down to

Turtles, stingrays and sharks are common in the area and there is ample opportunity for underwater photography among the nearby rich corals. The expedition leader is Dr Simon Spooner, a wellknown maritime archaeologist, founder of ADMAT, and Research Associate at the Centre for Maritime Archaeology and History, University of Bristol. The expedition will be based at the resort on

Maricaban Island, three hours south of Manila. The island is ten kilometres lona and two kilometres wide, with no roads or vehicles, surrounded by ain clear blue waters and rich coral with an abundance of colourful marine life. The resort is a small, local style family run guesthouse. It is a two-storev building made of concrete and local bamboo right on







30 metres.

X-RAY MAG: 3: 2005

science

Text by Michael Symes Photos by Peter Symes

The fishy art of survival

Is there any diver who has not been fascinated by the wonderful colours of reef fishes and the reefs of their habitat? Those of us who have been lucky enough to experience at first hand this interaction between these creatures and their environment. cannot fail to have wondered about this rich excess of colour and the reasons for it. In nature there is a reason for everythina - if we can but find it.

Humans use colours in many different ways. Normally, we only think of colours when they are being used in a decorative way; we liven up the interiors of our houses with paint and coloured wallpapers, and we brighten our textiles and clothes with many coloured dyes. And at sad events like funerals we also remove colour when we use black clothing.


However, although we are not generally conscious of it, colour plays a much more important part in our lives than this. It can be important for our very survival. For example, we use colours as a diagnostic tool for our health. Not only do we use pale skin to diagnose anaemia and yellow skin as a symptom of liver disease but the bruising from subcutaneous bleeding after a blow can also be observed. Bad teeth can also be diagnosed from their colour.

The use of colour is also important for warning purposes in the case of red traffic signal lights, for example, and the red colour of certain very poisonous toadstools and frogs. We also use colour diagnostically to tell us when our bread is baked, or tell a ripe apple from a unripe one. Colour is very important cosmetically when used both as a sexual signal and as a means of camouflaging bad skin. And colour is very important when used for identification purposes, such as the colour coding of electrical resistors and for product identification, the Kodak yellow film packaging being a typical example. And one could go on, as there are many other important functions of colour for us humans; whole books have, in fact, been written about this subject.

But what about the submarine world of

ABOVE: Scalefin Anthias RIGHT: Coral gardens, Sipadan Island, Malaysia





X-RAY MAG: 3:2005



Fish Fashion



RIGHT: French Angelfish, Cayman Islands

INSET: Pufferfish, Marsa Alam, Red Sea, Egypt

fishes? Have colours any importance for them? Or are the beautiful colours that divers see in fishes and coral reefs only observed by them and have no function at all for fishes? For there certainly aren't any fish-dentists examining their patients for teeth decay, or fish-bakers making bread.

Several theories have been put forward over the years regarding the wonderful colours of the fishes in and around the reefs.

It was thought that the colours developed through natural selection in order that males will be attracted to females. However, males and females often appear to be the same with regard to colouration.

Perhaps, it was supposed, the colours are warnings that certain fish are toxic or otherwise nasty to eat. This is true for example for the Box fish. However, many brightly coloured fish are excellent eating, not only for other fish but also for us

humans.

The gaudy appearance of the box fish reminds predators that poison is secreted through its skin when it is attacked. Predators associate the effects of its venom with the black and yellow com-



bination of warning colours and learn to avoid them.

Konrad Lorentz, the Austrian animal

behviourist, proposed that the fish colours might be acting as identifiers of possible mates. For humans this is no problem, as we only form a single species. For reef fishes, however, this could be a real problem as there are so many different species present in the reefs.

Or perhaps the colours are just a byproduct of fish-metabolism and have no real significance, neither at the present time nor over evolutionary time. However, from the point of view of evolution theory this seems unlikely.

Although there might be some truth in all of these theories the current consensus seems to be that fish use their colourings mostly for camouflage purposes. At first sight this would seem to be paradoxical, for the fish appear to us to be clearly observable against the uniform blue-grey background of the water or even against the many bright colours of the coral reefs. The critical words here, though, are "appear to us", for fish are



science

Fish Fashion

clearly not camouflaged against human sists of electromagnetic radiation rangina from the infra-red (wavlengths 700 sight. So, we can ask ourselves, are they camouflaged against nm and above), through the so-called non-humans, i.e. against to talk about colour objectively it has thus been

in Washington, D.C. All objective comparisons of colour, both above the water predatory fish species? What do and in it, are then made using such predatory fish actually see when they standards. look at their prev? To attempt an answer Secondly, there must be cells in the these questions we must first look at eve to detect this radiation. Most vertesome of the factors involved in the perbrates, including humans, use two sys-

The perception of colour

ception of colour.

Firstly, there must obviously be light present, without light nothing can be seen. Human beings have evolved their colour vision under sunlight. Sunlight con-

forgo their colspectral or rainbow colours red, orange, our vision when yellow, green, blue, violet, to the ultrait begins to get violet (shorter than about 400nm wavedark and switch length). Of course sunlight varies greatly over to their rod during the course of the day, from vision. the "white" light at noon to the reddish morning and evening lights. In order

The human eye is most sensitive to green (about 550 nm wavelength) in

neces-

define

a standard daylight. An

example of such a

standard is average noon sunlight

tems of light-sensitive cells in their eyes.

cells (three in humans) produce a sen-

sation of colour in abundant light, and

a single type of rod cell detects light

much more sensitively, but achromati-

cally, under reduced lighting conditions.

Two or more types of so-called cone

Thus, as a survival

strategy, humans

the middle of the spectrum, with the sensitivity falling to zero in the infra-red and ultra-violet i.e. we can detect neither ultra-violet light nor infra-red radiation. To enable us to perceive colour, the three types of cell in the human retina, are sensitive to the blue, green and red spectral regions respectively.

The relative amount of different light radiation falling on these three types of cell give rise to the perception of colour. For example, if there is rela-

tively a lot of light of, say, 600nm waveer wavelengths, we will perceive

So, when we humans perceive coloured objects we are using a specialised set of light sensitive cells under an illumination which preferably contains all the wavelengths to be found in sunlight at sea-level. Of course, we do observe coloured objects under quite different illuminations such

as the strong yellow sodium light of some street lamps. But as we have all experienced, this form of lighting disturbs our normal colour perception, and the colours of a given object seen under such lighting will generally be much different to that seen under normal daylight. To take an example, an object that looks a pure bright blue under ordinary daylight can appear to be quite



length and above, and little of the shortan orange/red colour.

black under yellow light. The percep-

mination.

Light

tion of the colour of an object therefore

Now, to any diver it is obvious that the

light penetrating below the surface of

water is apparently quite transparent it

does absorb red light weakly, and has a bluish colour - a white object under

the surface looks bluish-green. In 15m of

the seas is somewhat different to that of daylight above the surface. Although

depends critically upon the type of illu-



CLOCKWISE FROM LEFT: Snapper, Yellow Shrimpgobies, Batfish, Red Bigeye (Malaysia)



X-RAY MAG: 3: 2005 **ECOLOGY**

science water red light is reduced to a

quarter of its intensity.
Sunlight is not always available, especially in the ocean depths, so some animals produce their own illumination. Glow worms, fireflies and several species of fish produce their own light by a chemical reaction, chemiluminescence, which is a by-product of their metabolism rather than the more usual heat.

Furthermore, it seems that fish do not have the same type of cells in their eyes as we do to enable them to see colours – at least in the way we do.

We then arrive at the core of the problem. How do fish perceive other fish?

To get some idea of this, we need to understand how the eyes of fish are constructed and how they react to the light entering them. We thus have to study the visual biology of coral reef fishes.

Visual biology of coral reef fishes There has been a lot of research done on the vision of fishes, some of the most inter-

Fish Fashion


esting that being carried out on coral reef fishes by, among others, G.S. Losey at the Hawai'i Institute of Marine Biology, University of Hawai'i ,and N.J. Marshall at the Vision, Touch and Hearing Research Centre, University of Queensland, Australia. In three very interesting articles published in Copeia, vol 2003, No. 3 they discuss the visual pigments of Hawaiian reef fishes, the colours of Hawaiian coral reef fishes, and the environmental light in the ecology of reef fish vision.

Visual pigments in reef fishes

The eves of Hawaiian reef fish were examined for the spectral sensitivity of the visual pigments in the retina. The spectral absorption curves for the visual pigments of 38 species of Hawaiian fish were recorded using microspectrophotometry. The visual pigments of single cone-cells of the fish eyes had their maximum absorptions were at 347-376 nm (ultraviolet), 398-431 nm (violet) and 439-498 nm (blue). For humans the cone cells have maximum sensitivities at about 460 nm (blue), 540 nm (green) and 580 nm (orange). Thus, unlike humans, they had no visual pigments covering the green-yellow-red part of the spectrum. Generally speaking, there appear to be three types of short-wavelength vision in fishes: UV-sensitive, UV-specialized and violet-specialized. Some species, like the marine stickle back, in fact have four types of cone cells. At least some of the species examined could therefore possess true UV-colour vision and hue discrimination, although this would only be in a reduced part of the spectrum perceived by humans. This means that fishes cannot have the same perception of colour as humans.

UV-sensitive eyes are found throughout the fishes from at least two species of sharks to modern bony fishes. Eyes with specialized short-wavelength sensitivity (in the ultra-violet region of the spectrum) are common in tropical reef fishes. Water itself is fairly transparent to UV, with a more than 80% transmittance at wavelengths down to 300 nm. In research in which the visual perception of

ABOVE: Grouper RIGHT: Soft and hard corals, Malaysia





X-RAY MAG: 3: 2005



Wall corals with Anthias

Fish Fashion

fishes is concerned, because most glass and plastics are UV-opaque, it might be necessary to ensure that aquarium dividers, specimen holding containers, etc., are UV-transparent. Op. Cit.

The colours of coral reef fishes

The colours of 51 species of Hawiian reef fish were measured objectively using a spectrometer. Such measurements record, independently of any human eye, the different wavelengths of the ambient light that are reflected by the fishes. It is this reflected light that enters the eye of a human or a fish to be perceived as what humans call a colour. In common with other known reef fish populations Hawaiian reef fish reflect light in the spectral wavelength region of 300-800 nm. This is an illustration of the fact that we see reef fishes in all the colours of the rainbow. Yellow or orange with blue, yellow with black, and black with white are the most frequently combined colours.

The authors state that "trends in fish colours seem to indicate that there are both visually driven selection pressures and chemical or physical restraints on the design of colours. UV-reflecting colours can function as semi-private communication signals. White or yellow with black form highly contrasting patterns that transmit well through clear water."

But as we have seen, fish cannot perceive yellow as such, due to lack of the necessary visual pigments, and will thus only see it achromatically, i.e. non-coloured, as a lighter or darker grey. Therefore, the patterns perceived on fishes by other fish is not due to colour but only to an achromatic contrast between the reflecting white or partially reflecting yellow areas, and the almost totally non-reflecting black areas. Fishes see other fishes, not in colour, but only as patterns of non-coloured grey stripes or areas, and black. If these achromatic patterns are similar to those arising in the coral reef environment (for these highly colured reefs will also be seen achromatically)

then they will be camouflaged against predators.

We may conclude, then, that one of the main functions of the colours of reef fishes is for camouflage against their natural predators and not against we colour-perceiving humans who delight in their colours.

Camouflage

Although achromatic colour difference is probably the most important factor in successful fish camouflage it is interesting to take just a very short look at the other types of camouflage strategies used by fish.

Humans were very late compared with the fishes in discovering the survival advantages of camouflage on the battlefield, and it was not until the middle of the nineteenth century that

khaki uniforms were introduced in the fighting in Afghanistan.

The uniforms of modern soldiers are now nearly always basically khaki coloured to match with the earth colours of sand and soil, or khaki/green to match with foliage, depending on the battlefield. But this is not the only, or even main factor in camouflage.

Kahki as camouflage

Khaki, Urdu for dust-coloured, was first used for the uniforms of the English regiment of Sir Harry Burnett Lumsden in 1848 when he was fighting against the Afghans. All British trops in India adopted khahi in 1885. The Boers used khaki clothing as camouflage in the first Boer War; in the second Boer War the British did as well.

The French suffered heavy losses during the first World War, because the troops wore red trousers as part of

> their uniform rather than, say, khaki, thus learning a bitter lesson about the need for camouflage.

> > TOP TO
> > BOTTOM:
> > Common
> > Sand Goby
> > (Denmark)
> > Sculpine
> > (Denmark)
> > Crockodilefish
> > (Borneo)

INSET: Plaice (Denmark)

Movement, sound, silhouette, shine, shape and shadow can all betray the presence of a soldier to the enemy on the battlefield. For fishes the enemy are the predators, the sharks and killer whales, and the battlefield is the submarine environment in and around the coral reefs.

Plaice, turbot brill and flounder can match patterns of mud, gravel and sand so carefully that they can even mimic a chess-board.

Movement

One useful strategy is to keep still and hope that your enemy won't see you. This is a strat-

70 X-RAY MAG: 3: 2005 EDITORIAL FEATURES TRAVEL EQUIPMENT & NEWS ECOLOGY PROFILES PORTFOLIO CLASSIFIE

science

Fish Fashion

LEFT: Analer fish (Malaysia)



Which came first, fish color or reef color?

egy used by, for example, goby and sculpine.

Silhouette and shadow

These may be avoided by keeping away from light sources by hiding under an overhanging coral.

Shape

The problem here is to break up the familiar fish outline and make it less recognisable. Like the soldiers uniforms which are coloured in broken patterns to look like leaves, so can fish camouflage themselves. At the approach of a diver an angelfish will try to hide itself among the coral branches, where its stripes serve to confuse its outline.

Also, as soldiers attach leaves and grass to their helmets to camouflage their shape, so spider crabs attach pieces of algae to their carapaces.

We see, then, that fishes have evolved quite complex camouflage strategies for survival in and against the background of the coloured reefs. But quite another question is, of course, why the reefs themselves are so vividly coloured. What role do colours play for the reefs themselves? Are they camouflaging themselves against something? And if so, what? \blacksquare

Scuba Diving in Thailand

The Ocean Rover Liveabaord The brand new Ocean Rover is a 30meter long true luxury liveaboard offering all comforts and ease of diving operations that discerning liveaboard divers have come to expect. This fast vessel has state-ofthe-art technical equipment and the highest safety rating in the business.

There are eight cabins on the main and upper decks for maximum of sixteen passengers. Six of the cabins have queen-size double beds and single upper berths and panorama windows. Two of the cabins have wide upper and lower berths and dual portholes. All cabins feature individually controlled air-conditioning, plenty of storage space and private bathrooms.

The huge dive deck has several camera tables and rinse tanks, and the lower section of the deck slopes down to the waterfront for easy access to the water. The spacious salon offers comfortable dining and sitting arrangement, a fully equipped entertainment center and a camera charging area. There is also a bar and an extensive marine

The aft part of the upper deck is partially shaded and features a bar, a large table, and lounge chairs for relaxing between dives and admiring the scenery. This is everyone's favorite area! Ocean Rover's sixteen auests are looked after by twelve dedicated and friendly crew members.





Areas of operation

Ocean Rover's main area of operation is the Andaman Sea off the west coast of Thailand and Myanmar. The 8-night, 10-night and 11-night dive cruises take you to the Similan Islands, Richelieu Rock and Myanmar's Burma Banks and Mergui Archipelago. During the off season, the Ocean Rover operates diving cruises in North Sulawesi (June-August) and adventure cruises in Malaysia (September-October).

CONTACT:

Dominick Macan 800-794-9767 dom@reefrainforest.com

www.reefrainforest.com





71 X-RAY MAG: 3: 2005 **ECOLOGY**

Ice-Diving Explore the Russian underwater world in the White Sea

Text edited by Gunild Pak Symes Photos by Andrey Bizyukin, PhD.

The White Sea has sublime water clarity. It forms indescribably beautiful ice and peculiar fantastical ice shapes. The water temperature hovers around 0-10°C for ice diving. and nurtures plenty of marine life, which makes the White Sea one of the best spots in Europe dive sites on the frozen sea. Sledges full for ice-diving.

of St. Petersburg, in the Artic region of ed in warm folding-houses at the dive site. the far northwestern part of Russia, the Everything for the pleasure and comfort of White Sea is an inland sea that stretches divers is provided.

540 km from north to south and covers approximately 91,000 square kilometers. It is an inlet of the Barents Sea. In the winter, the White Sea is covered with ice from December until April. It is a perfect place

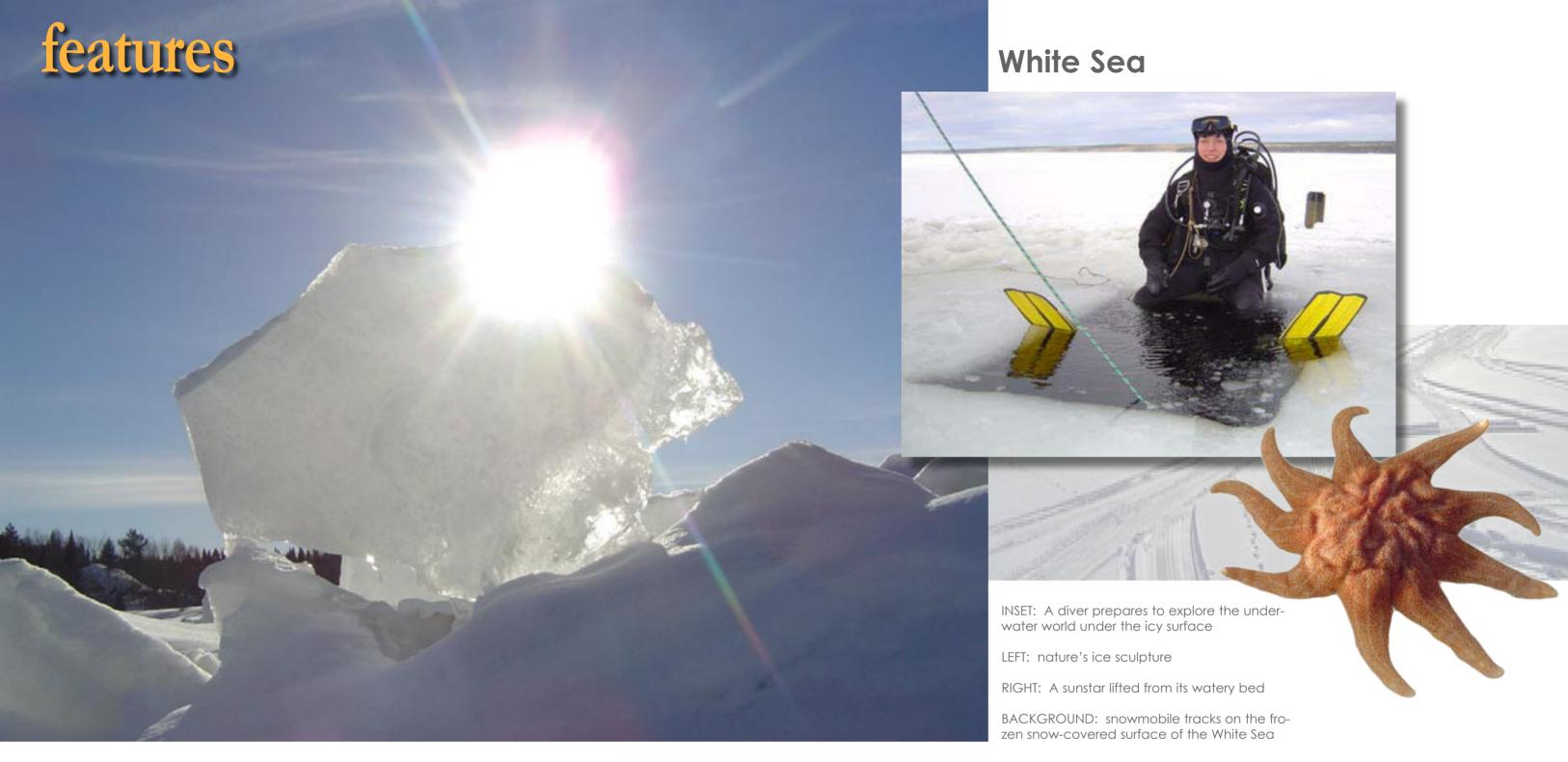
At Nereis Dive Center in Chupa, located on the Karelsky Shore of Kandalaksha Bay, divers use snowmobiles to race to various of diving tanks are transported across the lambent snow and ice while cold northern Located about 1200 km (800 miles) north wind whips divers' ears which are defrost-





The White Sea shore line is a spectacular gallery of natural ice sculptures in the winter

72 X-RAY MAG: 3: 2005 **FEATURES**



The main attraction in this scenic land is the White Sea. There is a serene beauty in winter, with the sea's undulating coastline Rocks are covered with soft corals, actinia where alacier movement has carved the landscape, fishing boats frozen along the shore, weather-worn cabins with wood smoke rising from their chimneys and the clinking silence above the ice-covered der, herring and cod. bays.

temperate to artic climate. Life thrives in a vivid and peculiar underwater world. and hydroids. Cracks in between stones reveal lots of starfish, crabs, shrimps, hermit crabs and sleeping fish. Among the fish species are lancet fish, rockfish, floun-

The fauna of the sea is reflective of the sea-hares can also be spotted at the black-cock, partridge, wood-grouse,

White Sea. The white whale is actually classified as a dolphin in Russia, even though Europeans consider it part of the whale family. Unlike dolphins, the white whale has active joints in the neck area that help it to easily turn its head.

Above water, one can spot squirrels and hares, bear, wolf, lynx, deer and White whales, seals, Greenland seals, elk. Bird watchers can find hazel-grouse,

geese at various times of the year. Deep and extensive forests of coniferous trees of things, such as flat bottom landscapes cover the region and filter the air. It is with large kelp, sheer walls with actinia, amazingly clean and fresh air.

Dive sites

A variety of dive sights and wrecks can grotto. be reached by one of the dive center's cutter ships within an hour or more from meters. The deeper the dive, the darker

ducks, sandpipers and nesting ember the base. Depending on the dive site and your qualifications, you can see a range ascidium, soft corals and bryozoa, small sea-urchins and White Sea crabs, lots of small sea animals, starfishes and a

Divers reach depths from 15 to 35



73 X-RAY MAG: 3: 2005 **FEATURES**



ABOVE: Light bursts through cracks in the surface ice creating an eerie frozen translucent roof over head



A diver gets ready to take the plunge in the first ice-dive of the day

and colder it gets, so appropriate gear is a must.

Wreck divers can explore a sunken fishing seiner on a shallow dive where numerous fish such as lancet fish, cod, rockfish, flounder, and small fishes make their home. Following are some of the most interesting dive sites to explore.

Chernyshov Island

(OSTROV CHERNYSHOV)

Ten to 15 minutes from the dive center is a dive site where soft corals grow densely along a rocky cape extending from a sandy precipice. Depth is 30-35 m. There are lots of ascidians and starfishes.

Deer Island Shipwreck

(OSTROV OLENIY)

At 18 m, there is a shipwreck near Deer Island 30 minutes from the center. The wreck stands upright on its keel. Divers can explore the interior of the ship.

Korovya Varoka (the rock)

(KOROVYA VAROKA – MATERIK)

Here, divers find wolf fishes, anemones, soft corals, shrimps, sea spiders, snails, mollusks and sea urchins. A wall leads to a heap of big stones with holes where the wolf fishes live. At 20m, a precipice drops to about 30-35 m beyond which lies a sandy bottom.

RIGHT: Gear and divers are transported to the dive site by snowmobile

White Sea

Kartesh Cape

(MYS KARTESH)

This dive is made from a cutter moored to a rock at a location near the Marine Biology Station of the Academy of Science where there is a beautiful stream. Divers follow a stone precipice below which wolf fishes make their home in a bunch of large boulders. Sea anemones populate the area, and at 22 m, there are densely packed soft corals growing on the smooth slime bottom. Depth ranges from 30-35 m.

Sidorov Island


(OSTROV SIDOROV - MEZHOSTROVYE)

Another dive made from a cutter at a location one and half hours from the dive center, divers explore a strait between two big islands. One can dive there even during a storm. On the Sidorov Island's side there is a good stand. At 3-4 m depth, one will find lots of small fishes and a vertical wall leading to a depth of 18 m where ascidians and sponges grow. A bit further along, one can find wolf fish, cod, crabs and shrimps living at a stone precipice with big stones and holes. The maximum depth is 25 m.

Keret' Island – Dry Rock

(OSTOV KKERET – SOOHAYA SKALA)

Listed as "an ideal diving site for beginners and wives," this location takes 40 minutes to reach by cutter from the dive center. At a stone precipice, divers can find lots of holes with wolf fishes. From 20 m, divers explore a sandy





X-RAY MAG: 3: 2005 EDITORIAL FEATURES TRAVEL EQUIPMENT & NEWS ECOLOGY PROFILES PORTFOLIO CLASSIFI



White Sea

Sunlight filters through various layers of ice creating a canopy of light gleaming through a golden glass-like ceiling.

▶ A delicate nudibranch is one of the many small creatures to be captured on macro photography at the whie Sea.

Nereis Dive Center is actually built on and around the hull of a ship renovated to house comfortable rooms, restaurant and dive center facilities

SY OF NERBS DIVE CENTER

bottom covered with different types of starfishes. Directly below the moored cutter at 3-5 m, there is a beautiful carpet of anemones, which grow on a vertical wall.

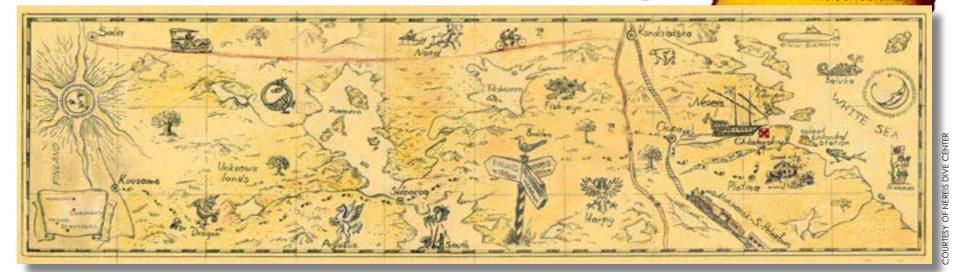
Kishkin Island – The Cave (OSTROV KISHKIN – GROT)

About two hours from the center, divers can enjoy cave diving at Kishkin Island. A vertical wall leads to a protruding rock at 20-22 m, which marks the entrance to the underwater cave. The cave's ceiling is covered with a carpet of anemones and soft corals. As one continues through the cave, the ceiling lowers and the walls narrow. At the end of the cave, depth meas-

ures 35 m. The walls have cracks in them where divers can find sleeping perches hiding. The exit can be seen from all points in the cave, which has a length of 20m. Vertical walls flank the right and left sides of the cave entrance. The cutter moors to the rock above the cave.

A Day in the Life of the Ice Diver

The daily routine involves a casual but satisfying schedule. Divers get up in the morning, go upstairs to the dining hall to have a hot breakfast of crepes, bread and marmalade, oatmeal, coffee or tea and special dishes prepared with fresh catches from the White Sea. After breakfast, staff



ABOVE: A hand-drawn map shows the geography and some of the attractions around Nereis Dive Center INSET: one of the many large anemones found thriving in the White Sea



75 X-RAY MAG: 3: 2005 EDITORIAL FEATURES TRAVEL EQUIPMENT & NEWS ECOLOGY PROFILES PORTFOLIO CLASSIFIE




ALL PHOTOS THIS PAGE BY PETER SYMES

and divers load their gear onto transport vehicles and drive across the ice to the dive site. Putting into sea and getting to the dive site usually takes about one and a half to two hours. It is also possible to dive close to the base, thereby saving time in transportation.

Then, there is the first dive, lunch at the island, second dive if desired and off you ao back to base to a warm shower and a short snooze

on a comfy bed in your cozy room at the ing anecdotes and tips are shared. hotel before it is time for dinner at the dive center's restaurant.

take of the local customs and bond with one's fellow dive buddies by sitting together and sweating in the beautifully constructed Russian birchwood sauna on the ground floor of the center. Divers swap ing experience. stories about diving the sea, and interest-



Personal accounts

Of course, after dinner one must par- Nobody tells a story better than those who experience ice-diving for themselves. Here are a couple personal accounts from local divers to give you a glimpse into the wonders of the White Sea ice-div-

Michael Vedekhin

Today, we went on a long trip to Cape Kartesh for a whole day. Snow scooters rode easily across the deep-frozen snow. Most of the way we rode through forest and finally found ourselves at the mouth of the Keret River. We were really amazed with the beauty of the nonfreezing rapids, bright sun and blue sky. We ventured out to Chupa Bay on the White Sea where a friend of mine caught sight of several seals lying on ice blocks in striking through it makes wonderthe distance.

At Cape Kartesh, the support team welcomed us - five people from the maintenance staff. The lanes were made, safety-lines were prepared, diving tanks and gear were waiting for the divers. Nearby there was a small, warm and comfy house. To say that we liked that dive is to say nothing! It was absolutely unbelievable and gorgeous!


Above all, there was the great visibility, which was more than 30 meters. The crystal clear waters gave us an opportunity to

take in a view of an absolutely fantastic landscape – stony conglomerations with ledges, laminaria seaweed gardens to a depth of five meters, And, starting at 20

knows how deep it is). From my position – I was almost at the end of the safety line - I could easily see other lanes and divers near them. Moreover, comparatively thin ice (25 cm) and bright sun ful eniamatic lighting effects. But the thing I really enjoyed was the shoreline. You cannot get the same view from the surface, but here there was an indescribable line of small and large pieces of ice broken up that created great patterns.

According to the computer, the water temperature here was about minus 1-20°C. That is why after 40 or 50 minutes in the water, one can feel a little bit cold.

After ascending to the surface, everybody felt amazed. We went to the house to warm up and have something to eat. and then hastened to make the next meters – a beautiful precipice (nobody dive. There are so many things to look at



CLOCKWISE FROM TOP LEFT: Soft coral, Nudibranch, Stauromedusae, Sculpine INSET: Sea devil



X-RAY MAG: 3: 2005 **FEATURES**

features White Sea

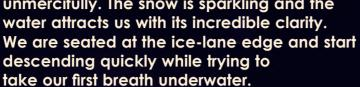
underwater! It was a really perfect, amazing unmercifully. The snow is sparkling and the and unusual dive.

Alexandra Vlasova

March 8 is International Women's Day. Let's celebrate this day with an ice-dive! The dive site is situated not far from the hotel, near Chernishev Island. Perfect dry, sunny weather. It takes us only five minutes by snowscooter to arrive at the dive site. My buddy, Julia Lonn, will have her first ice-dive, and I will have my first sea ice-dive.


After getting dressed in the warm house we do some planning near the ice-lane. The sun is beating

down





CLOCKWISE FROM LEFT: Stauromedusae, Wolf fish, Nudibranch, Tube worm, Grotto decorated with soft coral



ALL PHOTOS THIS PAGE BY PETER SYMES





Going deeper along the wall and paying close attention to the kelp, one can see plenty of life around – starfish, actinia, polyps and soft corals. The purpose of this dive is not to go too deep, but to Because of ebbs and flows, the ice along the shore and small grottos. Sunshine is coming through the ice-cracks and shimmers with lots of colors. Air bubbles traveling inside the ice intensify the impression. We are so delighted! Let's have some fun. Turning Russian village with visible remnants of the Soviet upside down we show each other figure skating. Unfortunately time is up and we have to ascend.

salute us. Well done, ladies! We get changed, go back to the hotel and have a hot sauna. Fabulous. over the world. unforgettable memories, good friends and excellent vacations.

Requirements

There are some things divers need to know and prepare before coming to the Nereis Dive Center for the ice diving experience including specific equipment requirements, certification requirements and special dering adventurers on the planet. Nostrovia! services available at the center.

It is recommended that divers be certified with one of the major dive education schools such as CMAS, PADI, NAUI or IDD. Divers are encouraged to bring their own dry suits, regulators (DIN or YOKE), BCD, fins, mask and snorkel.

There are convenient and very effective equipment drying rooms at the center, two compressors and a decompression chamber. It is possible to upgrade your qualification and get your next CMAS certificate at the dive center. One can also dive individually with an instructor.

The hotel, which was built by the owner-dive master, Yuri Borakov, and opened on July 15, 2003, offers double rooms, hot water, sauna and three meals a day in the hotel's restaurant. With a friendly and make an exploration of the ice (as much as possible), personable staff, the Nereis Dive Center and Hotel is the most comfortable and practical way to go when cracks and breaks, making underwater hummocks taking on the adventure of ice-diving in some of the most beautiful and awe-inspiring wilderness of the great northwestern artic region of Russia.

As Nereis Dive Center is located in Chupa, a small past and multi-generational peasant life, visitors are treated with the greatest care and pride. All the staff On the surface, the guys from the support group are local and wish to share their joy in the natural beauty and culture of their region with divers from all

> Not only will divers enjoy the natural beauty of the area and the White Sea, but divers will also experience the warmth and hospitality of the Russian people, their age-old customs and delicious hearty homecooked meals, traditional folk song and dance, lively discussions and Russian wry wit and humor, as well as lots of the best caviar and vodka available to wan-





X-RAY MAG: 3: 2005 **FEATURES**



History After 200 years of Mongol domination in the 13th-15th c., the Principality of Muscovy, which was established in the 12th c., was able to emerge and gradually expand with the conquest of surrounding principalities. The Romanov Dynasty continued the expansion across Siberia to the Pacific in the early 17th c. Territorial conquest continued with the Russian Empire through to the 19th c. The devestation left by the two World Wars led to the overthrow of the royal family in 1917. Soon Lenin and Communism came to power at the formation of the USSR. Russian dominance of the Soviet Union was strenathened by Stalin at the cost of millions of lives. Stagnation in the economy and society followed until Gorbachev introduced alasnost (openness) and perestroika (restructuring) in the 80's. Swift changes led to the splintering and fall of the Soviet Union in 1991. A struggle to establish a democratic political system and market economy has occupied Russia ever since. Recentralization of power and erosion of some democratic institutions have occured under President Putin while guerilla conflict in Chechnya still plaques Russian leadership.

X-ray mag

The important port on the White Sea is Arkhangelsk. For much of Russia's history this port was Russia's main center of international maritime trade. Norwegian and Russian sailors, merchants and fishermen interacted in the region of the

White Sea during the 18th and



ABOVE: Map of Chupa and surrounding area
INSET: Location of White Sea in relationship to Europe

Khetolambina

Nizhnyaya Pulonga

Peschanyy

Novosely Nil'maguba

Polyarnyy Krug

Verkhnyava

Poluboyarskaya

Chupa

19th c. During Soviet rule, the port became an important naval and submarine base and the White Sea was closed to Norwegians by 1918. The 1990's saw a reopening of the sea to Norwegian and other western scientists, plus trade and tourism.

Government: federation Capital: Moscow

Geography 17,075,200 sq km; Northern Asia bordering the Arctic Ocean, between Europe and the North Pacific Ocean. Regions west of the Urals are included with Europe; Terrain: broad plain with low hills west of Urals; vast coniferous forest and tundra in Siberia; uplands and mountains along southern border regions; Coastline: 37,653 km; Resources: wide natural resource base including major deposits of oil, natural gas, coal, many strategic minerals, timber; Formidable obstacles of climate, terrain, and distance hinder exploitation of natural resources; largest country in the world in terms of area but unfavorably located in relation to major sea lanes of the world; despite its size, much of the country lacks proper soils and climates (either too cold or too dry) for agriculture; Mount El'brus is Europe's tallest peak.

An inlet of the arents Sea, the White Sea is located on the North Western coast of Russia. Karelia lies to the west of the sea and the Kola peninsula lies to the north.

MURMANSK

Kuluzeru

sozero

Poyakonda,

Chërnaya Reka

Arctic Circle

Climate ranges from steppes in the south through humid continental in much of European Russia; subarctic in Siberia to tundra climate in the polar north; winters vary from cool along Black Sea coast to frigid in Siberia; summers vary from warm in the steppes to cool along Arctic coast.

Population The population of Russia is 143,782,338 (2004 est.), Ethnicity: Russian 81.5%, Tatar 3.8%, Ukrainian 3%, Chuvash 1.2%, Bashkir 0.9%, Belarusian 0.8%, Moldavian 0.7%, other 8.1%; Religion: Russian Orthodox, Muslim and other religions.

Currency Russian ruble (RUR). Exchange rates: 10 RUR = .27 EUR / .36 USD. **Language** Russian

Diving maximal depth of the White Sea (340 m); salinity varies from 0 ‰ in estuaries to 30 ‰ in places exceeding 200 m. Surface salinity in open sea is about 25 ‰. Upper water layer ranges 12-15°C and are inhabited by boreal spe-

cies. Deep sea areas are occupied mainly by arctic fauna.

Kandalakshskiv

White Sea

What to see: Anemones, large soft coral, huge starfish and sunstars, but the enourmous Russian sea kelp is seasonal and can only be seen in warmer weather. Dry suit required.

A deco-chamber is located at Nereis Dive Center in Chupa.

Travel Agency/Dive Center

Penguin Travel
www.penguin.dk

Nereis Dive Centre www.nereis.spb.ru

Web sites

Russian Tourism
www.russiatourism.ru
St. Petersburg
www.saint-petersburg.com
Hermitage Museum

www.hermitagemuseum.org
White Sea Biological Station
www.zin.ru/wsbs

Books

White Sea Ecology & Environment
V. Berger and S. Dahle, eds.,
Zoological Institute - Russian
Academy of Sciences, \$34 USD
Akvaplan-niva, Tromsø, 2001.
www.akvaplan.niva.no ■



Day 1 Depart from your local airport. Arrive in St. Petersburg. A guide meets you at the airport after visa and customs

check and drives you to your hotel in St. Petersburg. The day and evening are for your own sightseeing plans.

Day 2 The first half of the day is for your own sightseeing. Around 3pm, the guide comes to pick you up at your hotel and drives you to the train station where you take the Murmansk train around 3:45pm. You have quarters in the first class sleeper car. A host comes with small lunchboxes and serves tea and coffee. The train also has a restaurant car.

Day 3 Just after noon, the train arrives in Chupa. Staff from Nereis Dive Center picks you up in their minibus and drives about 40 km to the dive center-hotel. On arrival, you receive a little snack and a tour around the center. Relax in room.

Day 4 Breakfast at the center's restaurant. Dive trip with boat: First dive, lunch break, second dive optional. Return for dinner at the hotel.



Day 6 Breakfast. Dive trip with boat:
First dive, then a little hike on one
of the small islands where the guide
talks about the nature of the area.
Lunch follows in a tranquil spot and a
second dive. Return for dinner.

Day 7 Breakfast. Dive trip with boat:
First dive, excursion to the White Sea
Biological Station. Lunch follows in
a tranquil spot and a second dive.
Return for dinner at the hotel.



Day 8 Breakfast. Dive trip with boat: First dive, excursion to see wild birds, lunch break at a peaceful spot, second dive. Return to hotel for dinner. After dinner concert with local musical performing group.

Day 9 Return to St. Petersburg: Breakfast at the dive center-hotel and a quick morning dive if desired. Depart dive center around 2pm on the minibus to the train station at Chupa. Take the night train back to St. Petersburg.


Day 10 Arrive in St. Petersburg around mid-day. You are picked up and taken to your hotel. The day and evening are yours for your own activities.

Day 11 Departure from Russia: You are picked up at your hotel in the middle of the afternoon and driven to the airport where you take a flight back to your local airport.

Trip Extention: St. Petersburg is a city to explore and experience! You can arrange for more sightseeing days in the city prior to or after the dive trip to the White Sea.

Penguin Travel is the Blue Horizons' agent for air travel to Russia.

CONTACT: gunild@bluehorizons.dk
Blue Horizons Expedition & Dive Club
www.bluehorizons.dk



78 X-RAY MAG: 3: 2005 EDITORIAL FEATURES TRAVEL EQUIPMENT & NEWS ECOLOGY PROFILES PORTFOLIO CLASSIFIE



DYKKERCENTER

Sec_LANGELAND

DYKKERCENTRET

Thyges Dykkercenter

OUA-ECO

DiveShoppen

Udstyr og Kurser i City

Gothersgade 159 · 1123 København K

Telefon 3332 3537

www.diveshoppen.dk

SEACAM











EAGLEHAWK

DIVE CENTRE

Edwin Marcow

UW PHOTO

jj-technique.com

















Marimari Hotels & Resorts Guide

Malaysia Tourism/Tours/Agents

Pan Borneo Tours

www.bornsea.com

www.panborneo.com

Borneo Sea Adventures

www.borneodivers.info

www.borneo.org/ajwt

www.visitormalaysia.com

www.mattasabah.com

www.dive-malavsia.com

www.lanakawi-online.com

www.langkawicoral.com

www.marimari.com

All Malaysia.info

allmalavsia.info

PULAU PENANG

Langkawi Coral Dive Center

PULAU PAYAR MARINE PARK

Langkawi Coral Dive Center

Langkawi Coral Dive Center

www.langkawicoral.com

www.langkawicoral.com

link is €20 EUR / \$25 USD.

www.marimari.com

Marimari Hotels & Resorts Guide

Visit Malaysia

Explore Asia Tours

All Malavsia.info

allmalaysia.info

Dive Malaysia

WEST COAST

LANGAKAWI

Borneo Divers & Sea Sports

Adventure Journey World Travel

Marimari Hotels & Resorts Guide

(formerly Sipadan-Mabul Regal Tours)

www.marimari.com/hotel/malaysia/

Regional Tourism/Tours/Resorts

PULAU JARAK www.mir.com.my/potpourri/places/ Planet Scuba - Pulau Jarak dive sites www.planetscuba.com.my

EAST COAST

PERHENTIAN ISLANDS

www.perhentian.com.my www.perhentianisland.info Marimari Hotels & Resorts Guide www.marimari.com

REDANG ISLANDS Redana Beach Resort www.redang.com.my Coral Redang Island Resort www.coralredang.com.my Redana Lana Resort www.malaysiaislandresort.com Berjaya Redana Beach Resort www.berjayaresorts.com Marimari Hotels & Resorts Guide

PULAU TANGOL Tengol Island Resort www.journeymalaysia.com/ islandtenggolagua.htm

www.marimari.com

PULAU TIOMAN TourMalaysia www.impressions.com.my/tioman.htm Professional Divers Liveaboard www.professionaldivers.com Berjaya Tioman Beach Resort

Marimari Hotels & Resorts Guide www.marimari.com PULAU AUR

www.berjayaresorts.com

Professional Divers Liveaboard www.professionaldivers.com

SARAWAK Sarawak Tourism Board www.sarawaktourism.com

TANJUNG DATU NATIONAL PARK www.sarawaktourism.com/tdatu.html

TALANG SATANG NATIONAL PARK www.forestry.sarawak.gov.my

MIRI Sawawak Tourism www.sarawaktourism.com/miri.html

Marimari Hotels & Resorts Guide www.marimari.com

will follow. Price: 50 x 33 cm ad with logo is €40 EUR / \$50 USD. Text listing with

www.sabahtourism.com Sabah Hotel Association (SHA) www.borneo-online.com.my/hotel Sepilok Nature Resort sepilok.com Borneo Wet & Wild Safaris www.borneowetnwild.com

Sabah Tourism & Promotion

SABAH

SIPADAN

MABUL Sipadan-Mabul Resort www.sipadan-mabul.com.my Sipadan Water Village Resort www.swvresort.com

Sipadan Dive Centre Sdn Bhd www.mattasabah.com/sipadandive

KAPALAI & SIPADAN Pulau Sipadan Resort & Tours www.sipadan-resort.com

LABUAN Labuan Tourism - Wreck Diving www.labuantourism.com.my

PULAU TIGA Pulau Tiaa Resort www.pulau-tiga.com

LAYANG-LAYANG Layang-Layang Island Resort www.layanglayang.com

TUNKU ABDUL RAHMAN MARINE PARK Manukan Island Resort www.impressions.com.my Gayana Island Eco Resort www.impression.com.my

MANTANANI Mantanani Resort www.bornsea.com/mantanani/

KUDAT WRFCKS **Explore ASia Tours** www.mattasabah.com

LANKAYAN Lankavan Island Resort lankayan-island.com

MATAKING The Reef Dive Resort www.mataking.com
































Lerbjergvej 36

Saltofte-5610 Assens

Telefon 64 71 73 20









X-RAY MAG: 3: 2005 **CLASSIFIED**

Portfolio

Todd Essick



Ole Siren

"Goddesses, Sirens, and Mermaids" is an attempt to unite the grace and beauty of the sea with that of the female form and, in wedding the two, find a medium of expression capable of approaching the divine mystery all great art aspires to explore.

--- Todd Essick

Capturing Sirens

Recently named one of the top ten underwater photographers in the world by Unterwasser Magazine, award-winning American artist and photo journalist, Todd Essick, tells X-RAY MAG about his new book that is sure to appeal to the aesthetic tastes of many a diver, underwater art and marine life lover.

X-RAY MAG: Tell us about yourself and how you got into photography and into this particular style of photography.

TE: Well I had an interest in photography at a very early age. I think I had my first SLR when I was probably 12 or 13 which was kind of earlier than most. When I was in middle school, I managed to get the backing to do a yearbook even though the school was closing. So, here I was doing it even before high school. And then, throughout high school I always took pictures.

But then after high school, I didn't have the family support to pursue photography. They didn't believe it was a viable profession. So I went off to college to study biology, thinking that I might go into marine biology or something like that. And as I finished my first year of college, I found that I just really wanted to do photography.



X-RAY MAG: 3: 2005 EDITORIAL FEATURES TRAVEL EQUIPMENT & NEWS ECOLOGY PROFILES PORTFOLIO CLASSIFIE

Todd Essick

mercial art school. I went for two years commercial art doing advertising at the Art Institute of Fort Lauderdale. But in my last year of school, I got an internship with the Miami Herald and was bitten by the say, "Just shoot what we need. You don't photo journalism bug.

I almost didn't graduate from art school because I was spending all my time at the 'M' out on assignment for the Miami Herald — going on drug busts, murders, football games, baseball, tennis... anything they wanted me to do, I did. Through this work with the Miami Herald, I built up a it everyday.

Once I graduated from art school, I took my portfolio to the Associated Press in Miami. And the editor took a look at my stuff and said, "It looks pretty good. When do you want to start?" I said, "Tomorrow." He said, "All right."

So, for the next 7 to 8 years, I worked as want, get it and move on. a freelance daily photographer for them. I built up my reputation over the years with them, and it was really there that I cut my teeth at being a photographer.

tion, I would shoot tons of film, and I really didn't know what I was doing — that was the proving ground. That was where I really learned. By the time I left, I was shooting very little film and still getting just as good pictures. It was one of those "less is more" things, where I knew what I was supposed to be getting and nothing else.

It's really kind of a funny story... When I first started with Associated Press, I would bring back ten rolls from an assignment, and my boss would be shaking his head and saying, "What are you doing?" He'd

So, I decided that I would go to a com- the first roll and find a picture and say, "Here, print this. This is what we'll put out." and acquired an Associate's degree in But I'd say, "Well, what about the other nine rolls?" And he'd say, "I got the picture I need. I don't know what's on there, but I got this, so..." (Essick laughs) He'd have to shoot everything."

> I started figuring out what they needed and what the picture was. So, by the end, I was shooting one roll and a half a roll in another camera just in case the first camera didn't work. What's interestina, is that it's transcended to this project.

People ask me how much film I shoot. photoiournalism portfolio. I just had to do really don't shoot that much. I might average turning over the camera one or two times a day, maybe 10-12 rolls a day if I'm lucky. It's not that much film. It's because of what my editor at Associated Press said... I was really taught to wait for the moment. Shoot the picture, not everything before and after it. Pick what you

Photojournalism technique works perfectly with this project because it is such a fast moving process. The animals move and everything comes together. You're When I first started shooting on loca- watching it gel. You're anticipating it and watching. You go in thinking you want this picture — you have an idea of what you want — but it's not what you get. You can't predict how it's going to turn out. So, you're just watching and waiting for the moment. You think, "Yeah, that's a good picture" (click) and you take it. It's just grabbing the moment when you see

> X-RAY MAG: So how did this project come about? Was it your idea?

TE: Oh, yeah. When I was a photo journaldevelop the film and would go through ist, I was sent on a freelance assignment



Mermaid Ballet

In choosing a subject, the artist must consider first what it is he wishes to convey to his audience, what secrets he wishes to divulge, what enigmas he wishes to demystify.

--- Todd Essick



portfolio Todd Essick



Siren Tale

It is not surprising that two of the subjects artists have returned to time and again are the vast landscapes of the earth's oceans and the eloquent beauty of the female form. Taken together, these subjects represent all of the majesty, mystery and beauty one could ever wish to contemplate and ever fail to harness.

--- Todd Essick

for a weekly newspaper in Miami to do a story on the dolphin swim programs in The Keys of Florida, starting in Key West and Key Largo —there's about five or six of them, I guess. I started at Key West at dawn, shot a portrait of this guy, Ron, who takes people out to swim with wild dolphins.

I was packing up my bag and he goes, "What? You're not going to go out with me?" And I say, "Well, I've got five other assignments." And he says, "Well you come back when you can, and I'll show what it's really like swimming with wild dolphins."

So, about two weeks later, I go down to see Ron, and we fast become best friends. Flash ahead for the next five years...

Now, I am a daily news photographer in Miami, but when I need to get away, I go to Key West and go swimming with dolphins. I leave my cameras at home. I always leave my cameras to go to Key West.

I'd go down there, sleep on the boat, be like a crew member, and basically go find dolphins for the people to swim with since I had become adapted to doing so. Over the years, I learned how to get them to come to us.


When we saw them in the distance, Ron would just throw me in the middle of the ocean, leave me and sail off. I'd be playing with the dolphins and they'd sail back and the people would get in the water. I was just

having the time of my life.

Well, five or six years of doing this, it had basically become my escape. I never took an underwater picture. I was just on my own having fun.

Then, I had a really amazing experience with the dolphins. I got in with a pod — first a group of young males that were fooling around. They were playing with me, and I was swimming really hard. They'd come up to me — and you're talking about me swimming as hard as I can, and they're swimming as slow as they can — and trying to say to me, "Come on, man, come swim with us."

One dolphine would keep introducing me to the rest of the



Mermaid Affection



X-RAY MAG: 3: 2005 EDITORIAL FEATURES TRAVEL EQUIPMENT & NEWS ECOLOGY PROFILES PORTFOLIO

Todd Essick

pod, bringing others over to me. Then, I just had them all lined up beside me, and they were all saying in their dolphin way, "Come on, swim with us."

Then, they brought me to the rest of the pod. I was with 20 other dolphins. And males and so on. They were just letting me hang out with the group and watch — I was just part of the group. One kept saying, "Come on, come over with us." Or they would come over and check me out, "Hey, what's he doing?"

just so amazing. I was just overwhelmed Then, the Internet boom went bust, and with awe.

is watching from the boat. He sees it. He knows what I am going through because he's had it happen to him before.

The boat shows up, and I am totally exhausted. I've been swimming with these things for half an hour, and I am totally spent. I crawl up on the boat as the people get in the water, and the dolphins really didn't stick around that much longer. just turned to Ron — I really couldn't even talk — and he says, "So, they let you into the club today. They gave you the secret dolphin hand shake." And I said, "Yeah, TE: Yeah. But I wasn't intimidated. I saw his they sure did."

On our way back to shore, I said to Ron. "You know, if there was a way to illustrate the connection we have with these animals, this would be amazing." I thought maybe a beautiful nude woman swimming with these dolphins would make a beautiful picture and show that connection. Ron said, "That's a great idea. You better do it. Because if you don't, I will."

So, that was the initial idea. I went home, and I wrote it out on the computer — figuring it as a project with multiple animals and multiple locations — trying to figure out exactly what it would take to do it. Then I read it, and I said to myself,

"It can't be done. It's just impossible." The tangibles were just too great — too much money, too many tangibles. It just can't happen.

So, it sat on my computer. And I actually, at that point, got out of photography. there were moms and babies, dominant I got into the music business and some other businesses. I basically retired from photography. I ended up in Chicago with an Internet business. I was in love. Life was great — it was a great time. I was volunteering at the Shedd Aquarium swimming with beluga whales and Pacific white-sid-This went on for about a half hour. It was ed dolphins — just having a great time. my business crashed. I fell out of love. Finally, the boat comes back and Ron There I was, sitting at one of those crossroads in life, and I said to myself, "What do I do now?"

> David Doubilet came and spoke at the Shedd Aquarium. His pictures were just so incredibly inspiring. A little light bulb in my head went off. I turned to my buddy and I said, "It's time to do my project. What ever it takes." This was four and a half vears ago.

> X-RAY MAG: Doubilet's work tends to have that effect on people...

> work and as great as he is, it wasn't like I felt that I could never do something similar. Rather, I thought, "I want to do that, and I want to do my work, my project."

> Of course, I can't compare my work to his. All I can say, is that his work is inspiring, and it was really his images of the manta rays in Hawaii off the Kona Hotel where he used HMI lighting — heavy strong beams of light with the mantas and a diver — that inspired me. And I thought, "My God! You put a beautiful nude woman in that picture, and you have something."

> That's all I could think of. Every time I started looking at his stuff, I was thinking, "You know, if you put a beautiful nude




Connection

Artistic expression, like poetic expression, has long sought to speak the ineffable, to define that which defies definition, to impose scale upon the majesty of the universe and a palpable medium in which to portray its beauty.

--- Todd Essick



Todd Essick



To order Todd Essick's new book, go to www.essickphoto.com

woman in that — now that would really be a picture." (Essick laughs) It's already an incredible picture, and here I am trying to make it better.

I think people can also think in that way, but that one drops the nudes in with Photoshop or something like that. It's one of those dream shots. You could never do it. Well, that is I said, "What am I doing! This is crawhy I wanted to do what I do, because I also thought that it couldn't be done. I was doublful that way up to the time I had already started the project. I thought it couldn't be

When we first started, I went through a period of testing gear and films and models. We started in Crvstal River, Florida, to get with the manatees, and then we did a few dry runs out in the Bahamas with the dolphins, and I didn't get any pictures. zy." I'm thinking to myself, I might as well cut my losses now, because I have spent thousands of dollars and I don't have anything to show for it.

But I equated the situation to jump-

a beautiful deep pool of water and sharp jagged rocks at the bottom. Well, I am already over the waterfall, so I better be heading for the deep pool and staff members. not the rocks. I was committed, so I just kept going.

Thankfully, in our next time out lication stage? to the Bahamas, even though I wanted — just a couple of images. I said, "We're close. This can happen. We are going to get there." And the models agreed. They started making suggestions.

I was worried about the safety issues for them, and whether we were pushing the boundsaries too much. But, the modthis!" So, we continued.

we did it. And in the first real shoot, it was just amazing. I got just incredible images and built up on those. Our total trips out to the Bahamas were 4 or 5.

X-RAY MAG: So did the models also build up relationships with the dolphins?

TE: The dolphins in the images were those in the dolphin swim proarams, because I needed to be sure I could get dolphins. But even in the best of circumstances, dolphins can be skittish. It took many sessions for the dolphins to get very comfortable and to move very slowly.

What were the technical considerations you had to have underwater? I had a safety diver assigned to each model. It was their job to keep each woman safe. Get her air, make sure

ing off a waterfall, and there's she doesn't panic, make sure she is comfortable. For me, it is so important that each model is relaxed and comfortable, because it transcends into the pictures. I had about ten

And how did you get it into the pub-

It actually started out as a PR piece. the weather went bad on us, I I was going to do a booklet. Then, started to see the pictures that some of my friends in publishing started looking at it, and they said. "You know, a few more pictures and maybe some writing, break it up right — this could really be a book."

> So, then I approached the project in a whole different way. It graduated to a book. Then it all became about what to write for it and how to break it up, how to edit the pictures.

My original design was far from els said, "No, no, we can do what this book is now. I'd given a friend of mine, who is a book and We finally went out there and magazine designer, the specs of what I wanted the book to be. He basically laid it out the way I wanted it. But when I got to Singapore to look at the proofs, he said, "I want you to look at this idea I have. I laid it out in a different way, and I want you to look at it with an open mind.

> He pulled it up on the computer and I went through it. I looked at it again. I didn't say a word. I looked at it one more time, and then I turned to him, and I said, "It's yours. The book's not mine anymore. It's yours. It's beautiful." So, that's how the design came into being.

> X-RAY MAG: The book has a very classical look to it. It is not something you would normally see on the American market. This seems more likely to be something one would see in Europe. TE: In fact, I get a better response when I go to Europe. America has



UV-fotoutrustning för proffs Även för digitalkameror



AQUA-BILDER Leif-Göran Hjelm www.aqua-bilder.nu Tel: 0708-293341

Next Issue: MARCH



Focus on The Americas

Coming to a PC near you April 1st 2005!



Subscribe FREE!

To download your FREE copy, go to:



www.xray-mag.com



not really embraced my work as I thought they would or could. I guess I am a very open-minded liberal person, and this type of art to me is just natural. But to middle America, it's not. It's a little bit over the top.

Now, I guess the best explanation I can give, or an example, is this: I did a show in Chicago and a thirteen-year-old girl started paging through my work. And her mother came by and looked over her shoulder and pulled her away from the book. Then, I was in Antibes, (France), and I had my portfolio out and this mother is looking at my portfolio and telling me how incredible, how "magnifique" my work is, and her thirteen-year-old daughter walks by, and she grabs her and pulls her over to look at my work. That pretty much explains it right there.

The attitudes are completely different. I find that the Europeans understand what I am trying to do and appreciate it. I am not saying that people in America don't understand it. It just isn't their taste. But I think that the Europeans that I have met embrace it whole-heartedly. Not only do they get it, they love it. They love what I thought up and how I executed it, and they understand how it was done.

Immediately, when people see my work in America, all they see is the nudity.

X-RAY MAG: They can't get passed it? TE: Right. And they are not thinking what it took to get it, the concept, and putting it together, how much technical skill it took. Not to say that it happens every time: there are plenty of people that understand, that get it and the difficulty and are very impressed. But on a whole, it just seems like every time I go to Europe, I never get a negative response.

cal Greek ideal of beauty.



Mermaid's Smile

clearly and so beautifully.

TE: The reason why we chose the pic-X-RAY MAG: Your work shows that Classiture for the cover — and we had plenty of choices obviously — was be-TE: Yes, that's actually what I was going cause it had that "Come and join us" message, "Come and have fun."

behaviour between the two species so process and the technical aspects behind your work. We are so inundated with images, we often take it for granted how difficult it is to do something like this. This is definitely not Adobe Photoshop.

TE: Yes, right. It was so funny... when I did my first show in the United States with a bunch of other artists, I had a few pictures X-RAY MAG: You can also see the X-RAY MAG: Thank you for sharing your up and yeah, they immediately thought it

was Photoshop.

"Do you guys know what it took to get this?" And then, I had a very philosophito get some of the images out there now cal friend who said, "Oh, that was a compliment. You have to take it as a compliment. They just don't even think you can than I thought it would be. The amount of do this. It has to be Photoshop, because nobody could do it. And you've gone and done it."

somebody says something like — "it must be Photoshop" — Liust have to laugh, because I think back to that first time when manta rays, numerous kinds of sharks, I was so upset that someone could even bigger animals and more dangerous anithink that way about the work. I figure, mals. Some stuff with wrecks. So, there's if they think that, then I must be doing a host of ideas that I want to try before something right.

Then when they do finally find out that This is merely the introduction. it was not done with Photoshop they I can't believe you really did that!" They are so convinced that it is really Phothey are just really thrown on the floor. It's seeing that happen.

X-RAY MAG: And you did not do any spedodae and burn?

at all. And as you notice, we really worked hard at having no bubbles. There are very few pictures where you actually see bubthink that it was done with Photoshop, because it looks like I just took a picture shot

X-RAY MAG: No back-scatter. Excellent technique...

the ocean. In a lot of images, I like to and these were my tools. leave negative space to show infinity, which is very important in a lot of the pic- To order Todd Essick's book directly from tures. A lot of stuff is not shot very tight. the artist, visit: www.essickphoto.com. ally like that sense of infinity — just out there, where everything just disappears.

Todd Essick

X-RAY MAG: What is your next project? At first, I was just heart-broken. I thought, TE: This is actually the reason why the book is called "Beginnings" because I wanted and show people what I am doing, because it is a lot more difficult to do this time it took to get to this point was a lot.

I want to continue with this project. I want to work with bigger animals. So, now that's how I approach it when I think I have another book in me that may include these images or may not. I want to do humpback whales, whale sharks, I completely move on from this project.

get taken to that place, "Oh, my God! X-RAY MAG: Other underwater photographers who work with large animals such as whale sharks say it is very demanding toshop, that once you dispel that fact, work as you may have only five minutes with the animal before it moves on. These amazing, and I still get satisfaction out of large creatures swim very fast compared to us humans.

TE: Yes, and that's what's been really great. I get to meet these people at the cial printing techniques as far as contrast, shows such as DEMA who appreciate my work that have been nature photogra-TE: Right. It's all straight. No manipulation phers for a hell of a lot longer than I have and are much better at that type of work than Lam.

I don't consider myself a nature underbles. I think it is the reason why people water photographer at all. I am merely an underwater artist. I do underwater fine art. My medium just happens to be on land and stuck it right onto the water. photography, and I just happen to do it underwater. I can't compare myself to a David Doubilet or any of those guys. I am no where near them as far as nature pho-TE: For me, I like to show the expanse of tography. I just had an idea for a project

There are very few images that are. I re- Captain Ron Canning, Dolphin Watch: www.dolphinwatchusa.com

